

### **WASHOE COUNTY**

Integrity Communication Service www.washoecounty.us

#### STAFF REPORT BOARD MEETING DATE: April 23, 2019

**DATE:** February 20, 2019

**TO:** Board of County Commissioners

**FROM:** Julee Olander, Planner, Community Services Department, 775-328-3627

jolander@washoecounty.us

THROUGH: Mojra Hauenstein, Arch., Planner, Division Director, Planning &

Building Division, Community Services Department, 328-3619,

mhauenstein@washoecounty.us

**SUBJECT:** Public Hearing: Re-hearing and possible adoption of resolutions adopting

Master Plan Amendment Case Number WMPA18-0009 (1015 US Highway 395 S) and Regulatory Zone Amendment Case Number WRZA18-0008 (1015 US Highway 395 S), and if adopted, authorize the

Chair to sign the resolutions to that effect:

Master Plan Amendment: To adopt an amendment to the South Valleys Area Plan, a component of the Washoe County Master Plan, to add the Master Plan Category of Rural (R) on a ±2.56 acre parcel that was previously part of the Nevada State Department of Transportation (NDOT) right-of-way and currently has no assigned Master Plan Category. If adopted, the Master Plan Amendment will take effect after a determination of conformance with the Truckee Meadows Regional Plan by the Truckee Meadows Regional Planning Commission;

#### **AND**

Regulatory Zone Amendment: Subject to final approval of the associated Master Plan Amendment change and a finding of conformance with the 2012 Truckee Meadows Regional Plan, to recommend adoption of an amendment to the South Valleys Regulatory Zone Map, to add the Regulatory Zone of General Rural (GR) on a ±2.56 acre parcel that was previously part of the Nevada State Department of Transportation (NDOT) right-of-way and currently has no assigned Regulatory Zone.

The site is located at 1015 US 395 Highway S. The parcel (046-051-49) is  $\pm 2.56$  acres in size and is within the South Valleys Area Plan. The property owner is Michael D & Penny L Sayan. (Commission District 2.)

#### **SUMMARY**

This is a request to add the Master Plan Category of Rural (R) and to add the Regulatory Zone of General Rural (GR) on a  $\pm 2.56$  acre parcel that was previously part of the Nevada State Department of Transportation (NDOT) right-of-way and currently has no assigned Master Plan Category or Regulatory Zone.

Washoe County Strategic Objective supported by this item: Stewardship of our community.

#### **PREVIOUS ACTION**

On January 3, 2019, the proposed Master Plan Amendment and Regulatory Zone Amendment application was presented to the South Truckee Meadows/Washoe Valley Citizen Advisory Board (CAB) and the CAB voted unanimously in favor of the request.

On February 5, 2019, the Washoe County Planning Commission heard the Master Plan Amendment and Regulatory Zone Amendment request. The Planning Commission recommended adoption by a vote of seven in favor and none opposed.

On March 26, 2019, the Board heard the Master Plan Amendment and adopted and approved the Master Plan Amendment and Regulatory Zone Amendment and authorized the Chair to sign the two resolutions included as Attachments A and B. The Clerk noticed such hearing on March 15, 2019. However, due to a clerical error, notice was not properly given for said public hearing. The Notice of Hearing published in the local newspaper listed the wrong date for the public hearing. The Board must take corrective action to re-hear the issue following the Clerk's correct legal publication of the Notice of Hearing.

#### **BACKGROUND**

In 2001, the parcel was acquired by deed by the State of Nevada Department of Transportation (NDOT) as public right-of-way (ROW) for the construction of I-580 in Washoe Valley. In early October 2018 NDOT determined that the ROW area was no longer needed and was surplused by deed and the parcel was sold to a private individual. Public ROW does not have master plan designation or zoning and Washoe County, as the applicant, is requesting to establish the master plan designation and zoning on the parcel. The request is to establish a master plan designation of Rural (R) and a regulatory zone of General Rural (GR) for the  $\pm 2.56$  acre parcel that is located within the South Valleys Area Plan.

As indicated above, the prior public hearing was not properly noticed due to a clerical error for the date of the hearing in the published Notice of Hearing. This re-hearing is necessary to again review and hear the Master Plan Amendment and associated issues and take appropriate action.

#### **FISCAL IMPACT**

No fiscal impact.

#### RECOMMENDATION

It is recommended that the Board of County Commissioners affirm the decision of the Planning Commission and approve Master Plan Amendment Case Number WMPA18-0009 (1015 US Highway 395 S) and Regulatory Zoning Map Amendment Case Number WRZA18-0008 (1015 US Highway 395 S).

#### POSSIBLE MOTION

Should the Board agree with staff's recommendation, a possible motion would be:

"Move to adopt:

Master Plan Amendment Case Number WMPA18-0009 (1015 US Highway 395 S) - To adopt an amendment to the South Valleys Area Plan, a component of the Washoe County Master Plan, to add the Master Plan Category of Rural (R) on a  $\pm 2.56$  acre parcel that was previously part of the Nevada State Department of Transportation (NDOT) right-of-way and currently has no assigned Master Plan Category. If adopted, the Master Plan Amendment will take effect after a determination of conformance with the Truckee Meadows Regional Plan by the Truckee Meadows Regional Planning Commission;

**AND** 

Regulatory Zoning Map Amendment Case Number WRZA18-0004 (1015 US Highway 395 S) - Subject to final approval of the associated Master Plan Amendment change and a finding of conformance with the 2012 Truckee Meadows Regional Plan, to recommend adoption of an amendment to the South Valleys Regulatory Zone Map, to add the Regulatory Zone of General Rural (GR) on a  $\pm 2.56$  acre parcel that was previously part of the Nevada State Department of Transpiration (NDOT) right-of-way and currently has no assigned Regulatory Zone.

In making this motion, the Board is able to make the findings for the Master Plan Amendment as required by Washoe County Code Section 110.820.15(d):

- 1. <u>Consistency with Master Plan</u>. The proposed amendment is in substantial compliance with the policies and action programs of the Master Plan.
- 2. <u>Compatible Land Uses.</u> The proposed amendment will provide for land uses compatible with (existing or planned) adjacent land uses, and will not adversely impact the public health, safety or welfare.
- 3. <u>Response to Change Conditions</u>. The proposed amendment responds to changed conditions or further studies that have occurred since the plan was adopted by the Board of County Commissioners, and the requested amendment represents a more desirable utilization of land.
- 4. <u>Availability of Facilities</u>. There are or are planned to be adequate transportation, recreation, utility, and other facilities to accommodate the uses and densities permitted by the proposed Master Plan designation.
- 5. <u>Desired Pattern of Growth.</u> The proposed amendment will promote the desired pattern for the orderly physical growth of the County and guides development of the

County based on the projected population growth with the least amount of natural resource impairment and the efficient expenditure of funds for public services.

Further, the Board is able to make the findings for the Regulatory Zone Amendment as required by Washoe County Code Section 110.821.15(d):

- 1. <u>Consistency with Master Plan.</u> The proposed amendment is in substantial compliance with the policies and action programs of the Master Plan.
- 2. <u>Compatible Land Uses.</u> The proposed amendment will provide for land uses compatible with (existing or planned) adjacent land uses, and will not adversely impact the public health, safety or welfare.
- 3. <u>Response to Change Conditions; more desirable use.</u> The proposed amendment responds to changed conditions or further studies that have occurred since the plan was adopted by the Board of County Commissioners, and the requested amendment represents a more desirable utilization of land.
- 4. <u>Availability of Facilities.</u> There are or are planned to be adequate transportation, recreation, utility, and other facilities to accommodate the uses and densities permitted by the proposed amendment.
- 5. <u>No Adverse Effects</u>. The proposed amendment will not adversely affect the implementation of the policies and action programs of the Washoe County Master Plan.
- 6. <u>Desired Pattern of Growth.</u> The proposed amendment will promote the desired pattern for the orderly physical growth of the County and guides development of the County based on the projected population growth with the least amount of natural resource impairment and the efficient expenditure of funds for public services.
- 7. Effect on a Military Installation When a Military Installation is Required to be Noticed. The proposed amendment will not affect the location, purpose and mission of the military installation."

#### AND FURTHER.

Authorize the Chair to sign the two resolutions included as Attachments A and B to adopt the amendments to the South Valleys Master Plan Map, after a determination of conformance with the Truckee Meadows Regional Plan by the Truckee Meadows Regional Planning Commission, and Regulatory Zone Map."

#### Attachments:

Attachment A: Master Plan Amendment Resolution

Attachment B: Regulatory Zone Amendment Resolution

Attachment C: Planning Commission Signed MPA Resolution

Attachment D: Planning Commission Signed RZA Resolution

Page 5 of 5

Attachment E: Planning Commission Staff Report

Attachment F: Planning Commission Draft Minutes

Cc: Property Owner: Michael D & Penny L Sayan, 10151 US Highway 395 S, Carson

City, NV 89704



#### WASHOE COUNTY COMMISSION

1001 E. 9th Street Reno, Nevada 89512 (775) 328-2000

#### RESOLUTION ADOPTING AN AMENDMENT TO THE WASHOE COUNTY MASTER PLAN, SOUTH VALLEYS MASTER PLAN MAP (WMPA18-0009)

WHEREAS, the Washoe County Planning Commission adopted a resolution to approve a Master Plan Amendment on a ±2.56 acre parcel to add a Rural (R) master plan category that was previously part of the Nevada State Department of Transportation (NDOT) right-of-way and currently has no assigned Master Plan Category; and,

WHEREAS, the property is located at 1015 US Highway 395 S and is also known as APN 046-051-49; and,

WHEREAS, on February 5, 2019, the Washoe County Planning Commission held a public hearing and approved the proposed amendment and adopted Planning Commission Resolution Number 19-08 adopting Amendment Case Number WMPA18-0009; and recommended that the Washoe County Board of County Commissioners adopt the proposed amendment; and,

WHEREAS, upon holding a subsequent public hearing on April 23, 2019, this Board voted to adopt the proposed amendment, having affirmed the following findings made by the Planning Commission in accordance with Washoe County Code Section 110.820.15:

- 1. <u>Consistency with Master Plan.</u> The proposed amendment is in substantial compliance with the policies and action programs of the Master Plan.
- 2. <u>Compatible Land Uses</u>. The proposed amendment will provide for land uses compatible with (existing or planned) adjacent land uses, and will not adversely impact the public health, safety or welfare.
- 3. Response to Changed Conditions. The proposed amendment identifies and responds to changed conditions or further studies that have occurred since the plan was adopted by the Board of County Commissioners, and the requested amendment represents a more desirable utilization of land.
- 4. <u>Availability of Facilities.</u> There are or are planned to be adequate transportation, recreation, utility, and other facilities to accommodate the uses and densities permitted by the proposed Master Plan designation.
- 5. <u>Desired Pattern of Growth.</u> The proposed amendment will promote the desired pattern for the orderly physical growth of the County and guides development of the County based on the projected population growth with the least amount of natural resource. And:

South Valleys Area Plan Findings - Policy SV.29.1 & SV.29.3 (a part of the Master Plan)

#### SV.29.1

- a. The amendment will implement the Vision and Character Statement.
- b. The amendment conforms to all applicable policies of the South Valleys Area Plan for the type of application being considered; the Washoe County Master Plan as amended from

time to time; the Regional Water Management Plan as amended from time to time; and the policies of the Truckee Meadows Regional Plan applicable to the amendment under consideration.

c. The amendment will not conflict with or diminish the public's health, safety or welfare, including possible effects upon water quality and quantity.

#### SV.29.3

- a. At the time of a land use change application submittal, a study shall be submitted, which has been paid for by the applicant, relative to municipal water, sewer and storm water improvements that clearly identifies the impacts that may accompany such a land use change, and that such needed improvements have been determined to be in substantial compliance with all applicable existing facilities and resource plans for the South Valleys by the Department of Water Resources. For amendments that propose intensified commercial land use, the scale of the intended use has been shown to be consistent with the desired development and vitality of the community, as outlined in the Character Statement and Goal One of the Area Plan.
- b. Washoe County will work to communicate to the providers for transportation, water resources, schools and parks the community's needs as reflected in this plan.
- c. Any existing development in the South Valleys planning area which is subject to the conditions of a discretionary permit shall continue to comply with all applicable conditions of the discretionary permit during the term of the permit and shall be allowed to continue operation of its permitted activities as approved under the discretionary permit process.

WHEREAS, Under NRS 278.0282, before this adoption can become effective, this Board must submit this proposed amendment to the Regional Planning Commission and receive a final determination that the proposed amendment conforms with the Truckee Meadows Regional Plan;

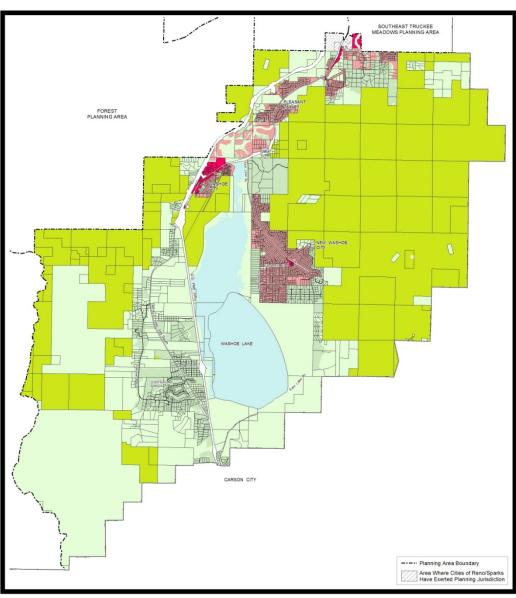
#### NOW THEREFORE BE IT RESOLVED,

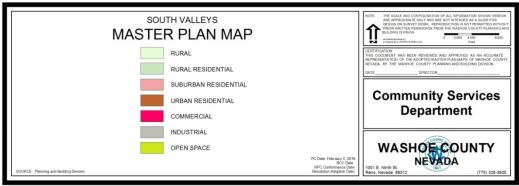
That the Washoe County Board of County Commissioners does hereby ADOPT the amendment to the South Valleys Master Plan Map (Case No. WMPA18-0009), as set forth in Exhibit A-1 attached hereto, to become effective if and when the County has received a final determination that the amendment conforms to the Truckee Meadows Regional Plan.

ADOPTED this 23rd day of April 2019, to be effective only as stated above.

	WASHOE COUNTY COMMISSION	
ATTEST:	Vaughn Hartung, Chair	
Nancy Parent, County Clerk		

Exhibit A-1







#### WASHOE COUNTY COMMISSION

1001 E. 9th Street Reno, Nevada 89512 (775) 328-2000

# RESOLUTION ADOPTING AN AMENDMENT TO THE SOUTH VALLEYS REGULATORY ZONE MAP (WRZA18-0008)

WHEREAS, the Washoe County Planning Commission adopted a resolution to amend the South Valleys Regulatory Zone map to add the Regulatory Zone of General Rural (GR) on a ±2.56 acre parcel (APN: 046-051-49) that was previously part of the Nevada State Department of Transportation (NDOT) right-of-way and currently has no assigned Regulatory Zone; and,

WHEREAS, On February 5, 2019, the Washoe County Planning Commission held a public hearing on the proposed amendment and recommended that the Washoe County Board of County Commissioners adopt Regulatory Zone Amendment Case No. WRZA18-0008, Planning Commission Resolution Number 19-07; and,

WHEREAS, upon holding a subsequent public hearing on April 23, 2019, this Board voted to adopt the proposed amendment, having affirmed the following findings as made by the Planning Commission, pursuant to Washoe County Code Section 110.821.35:

- 1. <u>Consistency with Master Plan</u>. The proposed amendment is in substantial compliance with the policies and action programs of the Master Plan.
- 2. <u>Compatible Land Uses.</u> The proposed amendment will not result in land uses which are incompatible with (existing or planned) adjacent land uses, and will not adversely impact the public health, safety or welfare.
- 3. Response to Changed Conditions; more desirable use. The proposed amendment identifies and responds to changed conditions or further studies that have occurred since the plan was adopted by the Board of County Commissioners, and the requested amendment represents a more desirable utilization of land.
- 4. <u>Availability of Facilities.</u> There are or are planned to be adequate transportation, recreation, utility and other facilities to accommodate the uses and densities permitted by the proposed amendment.
- 5. <u>No Adverse Effects.</u> The proposed amendment will not adversely affect the implementation of the policies and action programs of the Washoe County Master Plan.
- 6. <u>Desired Pattern of Growth.</u> The proposed amendment will promote the desired pattern for the orderly physical growth of the County and guides development of the County based on the projected population growth with the least amount of natural resource impairment and the efficient expenditure of funds for public services. And;

WHEREAS, This action will become effective after the adoption of Master Plan Amendment Case No. WMPA18-0009 by the Washoe County Commission and a subsequent favorable conformance review of that Master Plan Amendment by the Truckee Meadows Regional Planning authorities;

Regulatory Zone Amendment WRZA18-0008 1015 US Highway 395 S Page 2 of 3

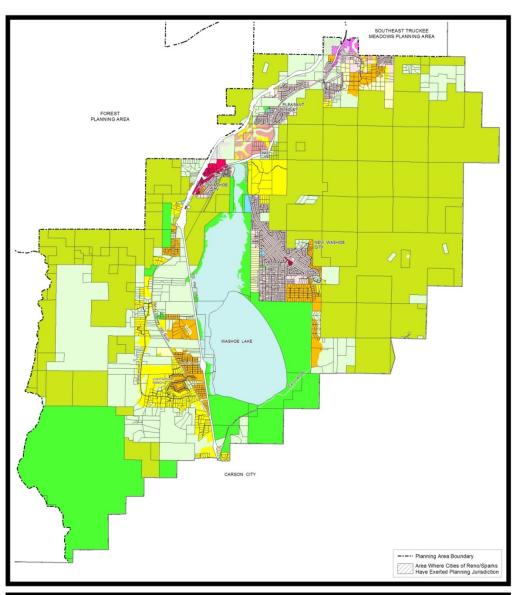
#### NOW THEREFORE BE IT RESOLVED,

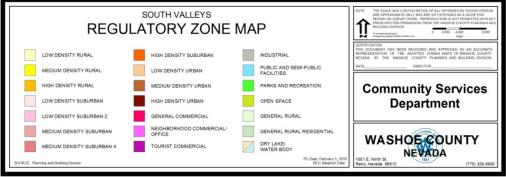
That the Washoe County Board of County Commissioners does hereby ADOPT the amendment to the South Valleys Regulatory Zone Map (Case No. WRZA18-0008), as set forth in Exhibit B-1 attached hereto, to become effective if and when the County has received a final determination that Master Plan Amendment Case No. WMPA18-0009 conforms to the Truckee Meadows Regional Plan.

ADOPTED this 23rd day of April 2019, to be effective only as stated above.

	WASHOE COUNTY COMMISSION
ATTEST:	Vaughn Hartung, Chair
Nancy Parent, County Clerk	

Exhibit B-1







#### RESOLUTION OF THE WASHOE COUNTY PLANNING COMMISSION

# INITIATING AND RECOMMENDING APPROVAL OF ADOPTING AMENDMENTS TO THE WASHOE COUNTY MASTER PLAN, SOUTH VALLEYS AREA PLAN, MASTER PLAN MAP (WMPA18-0009), AND RECOMMENDING ITS ADOPTION TO THE BOARD OF COUNTY COMMISSIONERS

#### Resolution Number 19-08

Whereas, Master Plan Amendment Case Number WMPA18-0009 came before the Washoe County Planning Commission for a duly noticed public hearing on February 5, 2019; and

Whereas, the Washoe County Planning Commission heard public comment and input from both staff and the public regarding the proposed master plan amendments; and

Whereas, the Washoe County Planning Commission gave reasoned consideration to the information it received regarding the proposed master plan amendments;

Whereas, the Washoe County Planning Commission has made the following findings necessary to support initiation and adoption of the proposed Master Plan Amendment Case Number WMPA18-0009, as set forth in NRS chapter 278 and Washoe County Code Chapter 110 (Development Code), Article 820:

#### Washoe County Code Section 110.820.15 (d) Master Plan Amendment Findings

- 1. <u>Consistency with Master Plan.</u> The proposed amendment is in substantial compliance with the policies and action programs of the Master Plan.
- 2. <u>Compatible Land Uses.</u> The proposed amendment will provide for land uses compatible with (existing or planned) adjacent land uses, and will not adversely impact the public health, safety or welfare.
- 3. Response to Change Conditions. The proposed amendment responds to changed conditions or further studies that have occurred since the plan was adopted by the Board of County Commissioners, and the requested amendment represents a more desirable utilization of land.
- 4. <u>Availability of Facilities.</u> There are or are planned to be adequate transportation, recreation, utility, and other facilities to accommodate the uses and densities permitted by the proposed Master Plan designation.
- 5. <u>Desired Pattern of Growth.</u> The proposed amendment will promote the desired pattern for the orderly physical growth of the County and guides development of the County based on the projected population growth with the least amount of natural resource impairment and the efficient expenditure of funds for public services.

#### South Valleys Area Plan Required Findings

- SV.29.1 In order for the Washoe County Planning Commission to recommend the approval of an amendment to the South Valleys Area Plan, the following findings must be made:
  - a. The amendment will implement the Vision and Character Statement.
  - b. The amendment conforms to all applicable policies of the South Valleys Area Plan for the type of application being considered; the Washoe County Master Plan as amended from time to time; the Regional Water Management Plan as amended from time to time; and the policies of the Truckee Meadows Regional Plan applicable to the amendment under consideration.
  - c. The amendment will not conflict with or diminish the public's health, safety or welfare, including possible effects upon water quality and quantity.

#### SV.29.3

- a. At the time of a land use change application submittal, a study shall be submitted, which has been paid for by the applicant, relative to municipal water, sewer and storm water improvements that clearly identifies the impacts that may accompany such a land use change, and that such needed improvements have been determined to be in substantial compliance with all applicable existing facilities and resource plans for the South Valleys by the Department of Water Resources. For amendments that propose intensified commercial land use, the scale of the intended use has been shown to be consistent with the desired development and vitality of the community, as outlined in the Character Statement and Goal One of the Area Plan.
- b. Washoe County will work to communicate to the providers for transportation, water resources, schools and parks the community's needs as reflected in this plan.
- c. Any existing development in the South Valleys planning area which is subject to the conditions of a discretionary permit shall continue to comply with all applicable conditions of the discretionary permit during the term of the permit and shall be allowed to continue operation of its permitted activities as approved under the discretionary permit process.

Now, therefore, be it resolved that pursuant to NRS 278.210(3):

- (1) Subject to adoption by the Washoe County Board of County Commissioners and a finding of conformance with the Truckee Meadows Regional Plan, the Washoe County Planning Commission does hereby adopt Master Plan Amendment Case Number WMPA18-0009, comprised of the map as included at Exhibit A to this resolution, descriptive matter and other matter intended to constitute the amendments as submitted at the public hearing noted above; and,
- (2) To the extent allowed by law, this approval is subject to the conditions adopted by the Planning Commission at the public hearing noted above.

A certified copy of this resolution shall be submitted to the Washoe County Board of County Commissioners and any appropriate reviewing agencies in accordance with NRS 278.220.

WASHOE COUNTY PLANNING COMMISSION

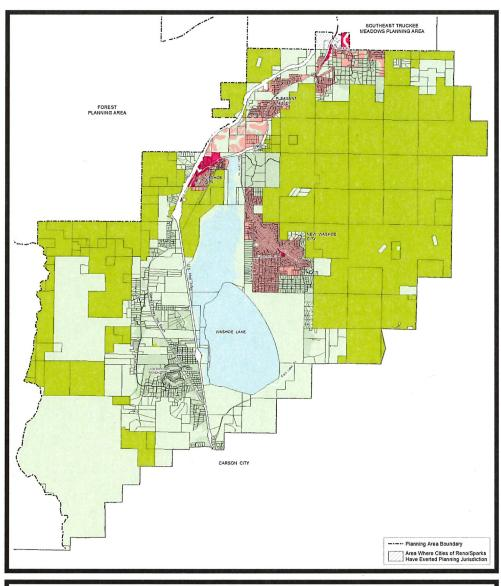
ATTEST:

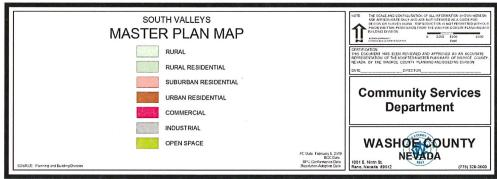
Trevor Lloyd, Secretary

Sarah Chvilicek, Chair

Attachment: Exhibit A – South Valley Area Plan Master Plan Map

#### Exhibit A, WMPA18-0009







#### RESOLUTION OF THE WASHOE COUNTY PLANNING COMMISSION

## INITIATING AND RECOMMENDING ADOPTION OF REGULATORY ZONE AMENDMENT CASE NUMBER WRZA18-0008 AND THE AMENDED SOUTH VALLEYS REGULATORY ZONE MAP

#### Resolution Number 19-07

Whereas Regulatory Zone Amendment Case Number WRZA18-0008 came before the Washoe County Planning Commission for a duly noticed public hearing on February 5, 2019; and

Whereas the Washoe County Planning Commission heard public comment and input from staff regarding the proposed Regulatory Zone Amendment; and

Whereas the Washoe County Planning Commission has given reasoned consideration to the information it has received regarding the proposed Regulatory Zone Amendment; and

Whereas the Washoe County Planning Commission has made the findings necessary to support initiation and adoption of this proposed Regulatory Zone Amendment as set forth in NRS Chapter 278 and Washoe County Code Chapter 110, Article 821, Amendment of Regulatory Zone;

Whereas the proposed Regulatory Zone Amendment shall be recommended for initiation and adoption pending initiation and adoption of the accompanying proposed Master Plan Amendment (WMPA18-0009) by the Washoe County Board of County Commissioners and a finding of conformance by the Truckee Meadows Regional Planning Commission; and

Whereas, pursuant to Washoe County Code Section 110.821.15(d), in making this recommendation, the Washoe County Planning Commission finds this proposed Regulatory Zone Amendment:

- 1. <u>Consistency with Master Plan.</u> The proposed amendment is in substantial compliance with the policies and action programs of the Master Plan;
- Compatible Land Uses. The proposed amendment will provide for land uses compatible with (existing or planned) adjacent land uses, and will not adversely impact the public health, safety or welfare;
- 3. Response to Change Conditions; more desirable use. The proposed amendment responds to changed conditions or further studies that have occurred since the plan was initiated and adopted by the Board of County Commissioners, and the requested amendment represents a more desirable utilization of land;
- 4. <u>Availability of Facilities.</u> There are or are planned to be adequate transportation, recreation, utility, and other facilities to accommodate the uses and densities permitted by the proposed amendment;

- 5. <u>No Adverse Effects.</u> The proposed amendment will not adversely effect the implementation of the policies and action programs of the Washoe County Master Plan,
- 6. <u>Desired Pattern of Growth.</u> The proposed amendment will promote the desired pattern for the orderly physical growth of the County and guides development of the County based on the projected population growth with the least amount of natural resource impairment and the efficient expenditure of funds for public services; and
- 7. Effect on a Military Installation When a Military Installation is Required to be Noticed. The proposed amendment will not affect the location, purpose and mission of the military installation.

Now, therefore, be it resolved that the Washoe County Planning Commission does hereby recommend adoption of Regulatory Zone Amendment Case Number WRZA18-0008 and the amended South Valleys Area Plan Regulatory Zone Map included as Exhibit A to this resolution to the Washoe County Board of County Commissioners.

ADOPTED on February 5, 2019.

WASHOE COUNTY PLANNING COMMISSION

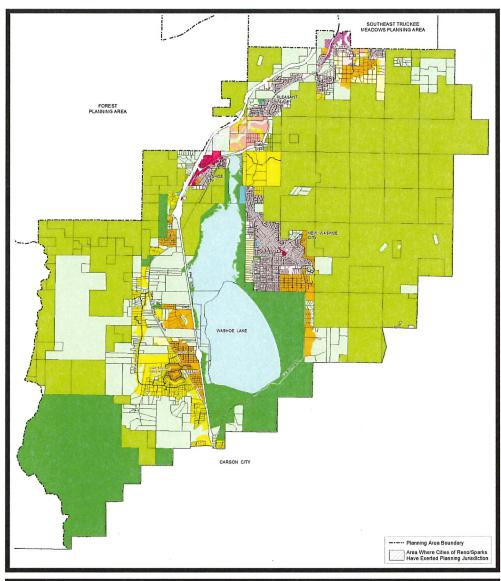
ATTEST:

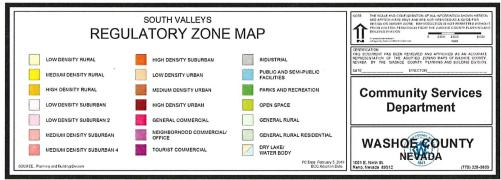
Trevor Lloyd Secretary

Sarah Chvilicek Chair

Attachment: Exhibit A – South Valleys Area Plan Regulatory Zone Map

#### Exhibit A, WRZA18-0008







### Planning Commission Staff Report

MASTER PLAN AMENDMENT CASE NUMBER: WMPA18-0009 (1015 US Highway 395 S) REGULATORY ZONE AMENDMENT CASE NUMBER: WRZA18-0008 (1015 US Highway 395 S)

BRIEF SUMMARY OF REQUEST: To adopt an amendment to the Washoe County Master Plan South Valleys Area Plan and amend the South Valleys

Regulatory Zone Map for a ±2.56-acre parcel

STAFF PLANNER: Planner's Name: Julee Olander

Phone Number: 775.328.3627

E-mail: jolander@washoecounty.us

#### **CASE DESCRIPTION**

For possible action, hearing, and discussion to initiate and adopt an amendment to:

- (1) To adopt an amendment to the South Valleys Area Plan, a component of the Washoe County Master Plan, to add the Master Plan Category of Rural (R) on a ±2.56 acre parcel that was previously part of the Nevada State Department of Transportation (NDOT) right-of-way and currently has no assigned Master Plan Category, and, if approved, authorize the chair to sign a resolution to this effect; and
- (2) Subject to final approval of the associated Master Plan Amendment change and a finding of conformance with the 2012 Truckee Meadows Regional Plan, to recommend adoption of an amendment to the South Valleys Regulatory Zone Map, to add the Regulatory Zone of General Rural (GR) on a ±2.56 acre parcel that was previously part of the Nevada State Department of Transpiration (NDOT) right-of-way and currently has no assigned Regulatory Zone, and, if approved, authorize the chair to sign a resolution to this effect.

Applicant: Washoe County **Property Owners:** Michael D & Penny L

Sayan

Location: 1015 US Highway 395 S

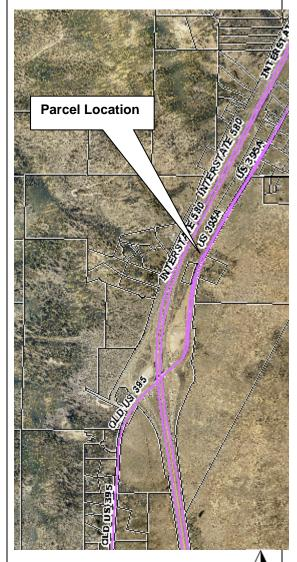
APN: 046-051-49 Parcel Size: ±2.56 acres Master Plan: Not Assigned Regulatory Zone: Not Assigned Area Plan: South Valleys Citizen Advisory Board: South Truckee Meadows/Washoe

Valley

Authorized in Article **Development Code:** 

820. Amendment of Master Plan; and Article 821, Amendment of Regulatory Zone

Commission District: 2 - Commissioner Lucey



Staff Report Date: January 10, 2019

#### MASTER PLAN AMENDMENT STAFF RECOMMENDATION

**INITIATE / APPROVE** 

INITIATE AND RECOMMEND APPROVAL

**DENY** 

#### **POSSIBLE MOTION**

I move that, after giving reasoned consideration to the information contained in the staff report and information received during the public hearing, the Washoe County Planning Commission adopt the resolution contained at Exhibit A to this staff report to amend the Master Plan as set forth in Master Plan Amendment Case Number WMPA18-0009 having made the following five findings in accordance with Washoe County Code Section 110.820.15(d) and the findings required by South Valleys Area Plan Policy SV.29.1 and SV.29.3.

(Motion with Findings on Page 15)

#### REGULATORY ZONE AMENDMENT STAFF RECOMMENDATION

**INITIATE / APPROVE** 

INITIATE AND RECOMMEND APPROVAL

**DENY** 

#### **POSSIBLE MOTION**

I move that, after giving reasoned consideration to the information contained in the staff report and information received during the public hearing, the Washoe County Planning Commission adopt the Regulatory Zone Amendment Case Number WRZA18-0008, having made all of the following findings in accordance with Washoe County Code Section 110.821.15(d).

(Motion with Findings on Page 16)

#### **Staff Report Contents**

Explanation of a Master Plan Amendment				
Explanation and Processing of a Regulatory Zone Amendment				
/icinity Map				
Background	atory Zone Amendment			
Existing and Proposed Master Plan Designation	8			
Existing and Proposed Regulatory Zoning	8			
Consistency with Master Plan and Regulatory Zone Map	9			
Compatible Land Uses	10			
South Truckee Meadows/ Washoe Valley Citizen Advisory Board (STMWV CAB)	11			
Public Notice	11			
Agency Comments	11			
Staff Comment on Required Master Plan Amendment Findings	12			
Staff Comment on Required Regulatory Zone Amendment Findings	13			
Recommendation	14			
Master Plan Amendment Recommended Motions	15			
Regulatory Zone Amendment Recommended Motions	16			
Appeal Process	17			
Exhibit Contents				
Master Plan Amendment Resolution	Exhibit A			
Regulatory Zone Amendment Resolution	Exhibit E			
Approved Unbuilt Map for South Valleys	Exhibit C			
Recorded Documents and Maps	Exhibit D			

South Truckee Meadows/ Washoe Valley Citizen Advisory Board Minutes ...... Exhibit E Noticing Map ......Exhibit F Agency Comments..... Exhibit G

#### **Explanation of a Master Plan Amendment**

The purpose of a Master Plan Amendment application is to provide a method of review for requests to amend the Master Plan.

The Master Plan guides growth and development in the unincorporated areas of Washoe County, and consists of three volumes. By establishing goals and implementing those goals through policies and action programs, the Master Plan addresses issues and concerns both countywide and within each community. Master Plan amendments ensure that the Master Plan remains timely, dynamic, and responsive to community values. The Washoe County Master Plan can be accessed on the Washoe County website at http://www/washoecounty.us, select Departments, Planning and Building, then Planning Documents (Master Plan, Regulatory Zone) - or it may be obtained at the front desk of the Washoe County Planning and Building Division.

<u>Volume One</u> of the Master Plan outlines six countywide priorities through the year 2025. These priorities are known as Elements and each is summarized below. The Land Use and Transportation Element, in particular, plays a vital role in the analysis of a Master Plan Amendment.

- <u>Population Element.</u> Projections of population, housing characteristics, trends in employment, and income and land use information for the County.
- <u>Conservation Element.</u> Information, policies and action programs, and maps necessary for protection and utilization of cultural and scenic, land, water, air and other resources.
- <u>Land Use and Transportation Element.</u> Information, policies and action programs, and maps defining the County's vision for development and related transportation facilities needed for the forecasted growth, and protection and utilization of resources.
- <u>Public Services and Facilities Element.</u> Information, policies and action programs, and maps for provision of necessary services and facilities (i.e. water, sewer, general government and public safety facilities, libraries, parks, etc.) to serve the land use and transportation system envisioned by the County.
- <u>Housing Element.</u> Information, policies and action programs, and maps necessary to provide guidance to the County in addressing present and future housing needs.
- Open Space and Natural Resource Management Plan Element. Information, policies and action programs, and maps providing the necessary framework for the management of natural resources and open spaces.

<u>Volume Two</u> of the Master Plan consists of 13 Area Plans, which provide detailed policies and action programs for local communities in unincorporated Washoe County relating to conservation, land use and transportation, public services and facilities information, and maps.

<u>Volume Three</u> of the Master Plan houses Specific Plans, Joint Plans and Community Plans that have been adopted by the Washoe County Board of County Commissioners. These plans provide specific guiding principles for various districts throughout unincorporated Washoe County.

Requests to amend the Master Plan may affect text and/or maps within one of the six Elements, one of the 13 Area Plans, or one of the Specific Plans, Joint Plans or Community Plans. Master Plan Amendments require a change to the Master Plan and are processed in accordance with Washoe County Chapter 110 (Development Code), Article 820, Amendment of Master Plan.

When making a recommendation to the Washoe County Board of County Commissioners to adopt a Master Plan amendment, the Planning Commission must make at least three of the five findings as set forth in Washoe County Code (WCC) Section 110.820.15(d). If a military installation is required to be noticed, then an additional finding of fact pursuant to WCC Section 110.820.15(d)(6) is required. If there are findings relating to Master Plan amendments contained in the Area Plan in which the subject property is located, then the Planning Commission must also make all of those findings. A recommendation to adopt the Master Plan amendment requires an affirmative vote of at least 2/3's of the Planning Commission's total membership.

If adopted by the Planning Commission, it will then need to be adopted by the Washoe County Board of County Commissioners. After which it will then require conformance review with Truckee Meadows Regional Plan.

This master plan amendment is proposing to establish 2.56 acres as designated Rural (R) category.

#### **Explanation and Processing of a Regulatory Zone Amendment**

The following explains a Regulatory Zone Amendment, including its purpose and the review and evaluation process involved for an application with such a request.

The purpose of a Regulatory Zone Amendment (RZA) is to provide a method for amending the Regulatory Zone Maps of Washoe County. The Regulatory Zone Maps depict the Regulatory Zones (i.e. zoning) adopted for each property within the unincorporated area of Washoe County. The Regulatory Zones establish the uses and development standards applied to each property.

Regulatory zones are designed to implement and be consistent with the Master Plan by ensuring that the stability and character of the community will be preserved for those who live and work in the unincorporated areas of the County. A regulatory zone cannot be changed if it conflicts with the objectives or policies of the Master Plan, including area plans that further define policies for specific communities. The Master Plan is the blueprint for development within the unincorporated County. Pursuant to NRS 278, any action of the County relating to zoning must conform to the Washoe County Master Plan.

Evaluation of the proposed Regulatory Zone Amendment involves review for compliance with countywide policies found in Volume One of the Washoe County Master Plan and applicable area plan policies found in Volume Two of the Washoe County Master Plan. If the subject parcel(s) is within a Specific Plan, Joint Plan or Community Plan found in Volume Three of the Master Plan, then supplemental review shall be required to ensure compliance with the applicable plan. Additionally, the analysis includes review of the proposed amendment against the findings found in Article 821 of the Washoe County Development Code and any findings as set forth in the appropriate Area Plan.

Requests to change a regulatory zone affecting a parcel of land or a portion of a parcel are processed under Article 821, Amendment of Regulatory Zone, of the Washoe County Development Code. Rezoning or reclassification of a lot or parcel from one Regulatory Zone to another requires action by both the Planning Commission and the Board of County Commissioners.

The Planning Commission may deny a Regulatory Zone Amendment or it may recommend approval or modification of an amendment to the Board of County Commissioners. Upon an affirmative recommendation by the Planning Commission, the Board of County Commissioners is required to hold a public hearing which must be noticed pursuant to WCC Section

110.821.20. Final action is taken by the Board of County Commissioners who may adopt, adopt with modifications, or deny the proposed amendment.

This amendment to the South Valleys Regulatory Zone Map is proposing to establish 2.56 acres as General Rural (GR).



**Vicinity Map** 

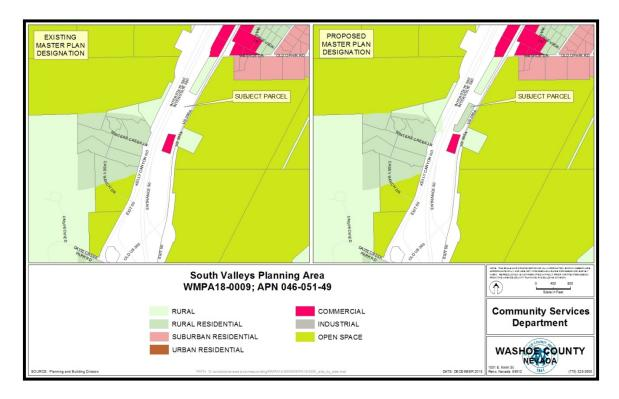
#### **Background**

In 2001 parcel 046-051-49 was acquired by deed by the State of Nevada Department of Transportation (NDOT) as public right-of-way (ROW) for the construction of I-580 in Washoe Valley. However, in early October 2018 NDOT determined that the ROW area was no longer needed and was surplused by deed and the parcel was sold to a private individual (See Exhibit D). Public ROW does not have master plan designation or zoning and Washoe County, as the applicant, is requesting to establish the master plan designation and zoning on the parcel.

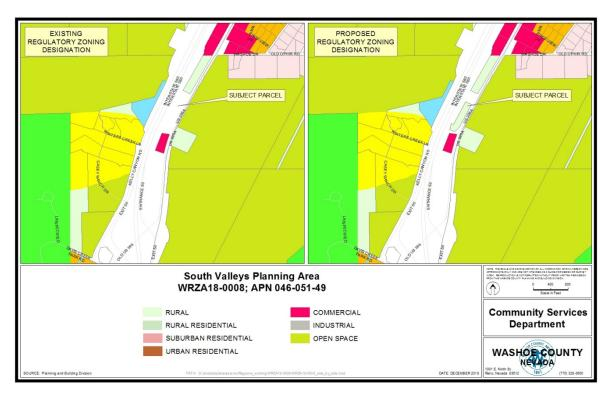
#### **Analysis**

The request is to establish a master plan designation and a regulatory zone for a ±2.56 acre parcel that is located within the South Valleys Area Plan. The request is for the master plan category of Rural (R) and the regulatory zone of General Rural (GR). There is one single family house and an accessory building, that has been used as a residence and an office for NDOT; these buildings were constructed in 1990's. The main residence is a two-story 2,154 sq. ft. house and the other building is 1,802 sq. ft. in size and there is also, a 208 sq. ft. garage. The parcel is located between I-580 and US Highway 395 in Washoe Valley and NDOT ROW borders the parcel to the north and south. The closest parcel to the north has a master plan designation of Rural (R) and a regulatory zone of General Rural (GR) and the closest parcel to the south has a master plan designation of Commercial (C) and a regulatory zone of General Commercial (GC).

Staff researched the land use and regulatory zone designation of the parcel before the parcel was public ROW and it appears that it was designated Rural (R) and zoned General Rural (GR). Staff determined that it was appropriate to re-establish the previous master plan designation and regulatory zone. Also, most of the surrounding parcels are designated R and the parcel to the north has a regulatory zone of GR. The subject parcel is only ±2.5 acres in size, which does not meet the minimum lot size for the regulatory zone of GR, which is 40 acres; however, the parcel is an existing property with an existing residential use and the proposed master plan land use and regulatory zone is consistent (identical) with the previous land use and regulatory zone. The site is located outside of the Truckee Meadows Service Area (TMSA), which prevents commercial uses from being established. There are parcels in the area zoned GR that have similar characteristics and do not meet the minimum lot size of 40 acres. The buildings on the site are in in need of repair and the owner is currently repairing the main residence. The owner has indicated that the building used as a residence and office will be repaired it in the future. The proposed master plan and regulatory zone amendments will help support the needed improvements to the property by simplifying the building permit process.



#### **Existing and Proposed Master Plan Designation**



#### **Existing and Proposed Regulatory Zoning**

#### **Consistency with Master Plan and Regulatory Zone Map**

Master plan amendments and regulatory zone amendments are to be reviewed for consistency with applicable policies and action plans of the Washoe County Master Plan. The following Master Plan policies and programs are applicable to the proposed amendment requests.

#### **South Valleys Area Plan Findings**

Master plan amendments are required to be reviewed for compliance with applicable goals and policies of the South Valleys Area Plan, which is a part of the Washoe County Master Plan. The following goals and policies of the South Valleys Area Plan are applicable to the proposed amendment requests.

- SV.1.7 The following Regulatory Zones are permitted within the West Washoe Valley Rural Character Management Area:
  - a. General Rural (GR One unit per 40 acres).
  - b. Low Density Rural (LDR One unit per 10 acres).
  - c. Medium Density Rural (MDR One unit per 5 acres). (Limited to the areas designated MDR as of the effective date of this plan.)
  - d. Public/Semi-public Facilities (PSP).
  - e. Parks and Recreation (PR).
  - f. Open Space (OS).
  - g. High Density Rural (HDR One unit per 2.5 acres). (Limited to the areas designated HDR as of the effective date of this plan.)

<u>Staff Comment</u>: The proposed General Rural (GR) is an allowed regulatory zone within the West Washoe Valley Character Management Area.

- SV.29.1 In order for the Washoe County Planning Commission to recommend the approval of an amendment to the South Valleys Area Plan, the following findings must be made:
  - a. The amendment will implement the Vision and Character Statement.
  - b. The amendment conforms to all applicable policies of the South Valleys Area Plan for the type of application being considered; the Washoe County Master Plan as amended from time to time; the Regional Water Management Plan as amended from time to time; and the policies of the Truckee Meadows Regional Plan applicable to the amendment under consideration.
  - c. The amendment will not conflict with or diminish the public's health, safety or welfare, including possible effects upon water quality and quantity.

<u>Staff Comment</u>: The proposed change is not in conflict with these findings and will implement the Vision and Character Statement, will meet all of the South Valleys policies and not conflict with or diminish the public's health, safety or welfare, including possible effects upon water quality and quantity.

- SV.29.3 In order for the Washoe County Planning Commission to recommend approval of an amendment involving a change of land use, the following applicable findings must be made, commensurate with a change in regulatory zone per NRS:
  - a. At the time of a land use change application submittal, a study shall be submitted, which has been paid for by the applicant, relative to municipal

water, sewer and storm water improvements that clearly identifies the impacts that may accompany such a land use change, and that such needed improvements have been determined to be in substantial compliance with all applicable existing facilities and resource plans for the South Valleys by the Department of Water Resources. For amendments that propose intensified commercial land use, the scale of the intended use has been shown to be consistent with the desired development and vitality of the community, as outlined in the Character Statement and Goal One of the Area Plan.

- Washoe County will work to communicate to the providers for transportation, water resources, schools and parks the community's needs as reflected in this plan.
- c. Any existing development in the South Valleys planning area which is subject to the conditions of a discretionary permit shall continue to comply with all applicable conditions of the discretionary permit during the term of the permit and shall be allowed to continue operation of its permitted activities as approved under the discretionary permit process.

<u>Staff Comment</u>: There is no proposed change of land use because the parcel has no master plan designation or regulatory zoning. The application is reestablishing the parcel and the uses that have been on the site and staff does not see a need for any further information or study to be submitted showing that the services are adequate for the site.

#### **Compatible Land Uses**

In determining compatibility with surrounding land uses, staff reviewed the Land Use Compatibility Matrix with the proposed regulatory zones. The compatibility matrix is found in the Land Use and Transportation Element in Volume One of the Washoe County Master Plan. The compatibility between the proposed and existing adjacent regulatory zones is captured in the table below:

#### Compatibility Rating of Proposed Regulatory Zone with Existing Regulatory Zones on Closest Adjacent Parcels

Proposed Regulatory Zone	Existing Regulatory Zones on Closest Adjacent Parcels	Compatibility Rating
General Rural (GR)	General Rural (GR) (located to the north)	High
	Open Space (OS) & General Rural (GR) (located to the east)	High
	General Commercial (GC) (located to the south)	Low
	Public Semi Public Facilities (PSP) (located to the west)	Medium

Staff Report Date: January 10, 2019

High Compatibility: Little or no screening or buffering necessary. Medium Compatibility: Some screening and buffering necessary. Low Compatibility: Significant screening and buffering necessary.

#### South Truckee Meadows/ Washoe Valley Citizen Advisory Board (STMWV CAB)

NRS 278.210(2) and WCC Section 110.820.20 require a neighborhood meeting for any proposed master plan amendment. The neighborhood meeting was held at the scheduled STMWV CAB meeting on January 3, 2019 and the CAB members voted unanimously in favor of the request (See Exhibit E to review the CAB minutes).

#### **Public Notice for Master Plan Amendment**

Notice for master plan amendments has been provided in accordance with the provisions of Nevada Revised Statutes 278.210, as amended; and Notice for Regulatory Zone amendments has been provided in accordance with the provisions of Nevada Revised Statutes 278.260, as amended. The time and place of the public hearing must be provided in at least one publication or a newspaper of general circulation in the city or county, at least 10 days before the day of the public hearing. NRS requires a minimum of 30 separate property owners be noticed within a 750 foot radius of the subject parcel to which the proposed amendment pertains.

A minimum of 30 property owners within 750 feet of the area to which the proposed amendment pertains must be noticed by mail at least 10 days before the public hearing date. Notice must also be given in a newspaper of general circulation within Washoe County at least 10 days before the public hearing date.

Noticing for this proposal: Thirty-one (31) property owners were noticed by mail not less than 10 days before the public hearing. (See Exhibit F)

#### **Public Notice for Regulatory Zone Amendment**

Notice for Regulatory Zone amendments must be given in accordance with the provisions of Nevada Revised Statutes 278.260, as amended, and WCC Section 110.821.20.

Owners of all real property to be noticed are owners identified on the latest County Assessor's ownership maps and records. Such notice is complied with when notice is sent to the last known addresses of such real property owners as identified in the latest County Assessor's records. Any person who attends the public hearing is considered to be legally noticed unless those persons can provide evidence that they were not notified according to the provisions of WCC Section 110.821.20.

Noticing for this proposal: Thirty-one (31) property owners were noticed by mail not less than 10 days before the public hearing. (See Exhibit F)

#### **Agency Comments**

The proposed amendment was submitted to the following agencies for review and comment.

- State of Nevada
  - Department of Transportation
- Washoe County Community Services Department
  - o Engineering and Capital Projects
  - o Traffic
  - Planning and Building
- Washoe County Health District

- Environmental Health Services
- Truckee Meadows Fire Protection District
- Regional Transportation Commission
- Washoe-Storey Conservation District

A comment was received from Washoe County Health District – Environmental Health Services. (See Exhibit D)

#### **Staff Comment on Required Master Plan Amendment Findings**

WCC Section 110.820.15(d) requires the Planning Commission to make at least three of the six findings of fact to recommend approval of the amendments to the Washoe County Board of County Commissioners. South Valleys Area Plan Policy 29.1 requires three additional findings to be made. The following findings and staff comments on each finding are presented for the Planning Commission's consideration:

- 1. <u>Consistency with Master Plan.</u> The proposed amendment is in substantial compliance with the policies and action programs of the Master Plan.
  - Staff Comment: Staff Comment: The proposed amendment does not conflict with the policies and action programs of the Master Plan.
- Compatible Land Uses. The proposed amendment will provide for land uses compatible
  with (existing or planned) adjacent land uses, and will not adversely impact the public
  health, safety or welfare.
  - Staff Comment: The subject site is adjacent to areas that are developed at a similar density to the proposed density.
- 3. Response to Change Conditions. The proposed amendment responds to changed conditions or further studies that have occurred since the plan was adopted by the Board of County Commissioners, and the requested amendment represents a more desirable utilization of land.
  - Staff Comment: The parcel was part of Nevada State Department of Transportation right-of way and establishing the proposed master plan designation represents the change of ownership of the property to a private individual.
- 4. <u>Availability of Facilities.</u> There are or are planned to be adequate transportation, recreation, utility, and other facilities to accommodate the uses and densities permitted by the proposed Master Plan designation.
  - Staff Comment: There are existing buildings on the property with a well and septic system and access to US Highway 395 S.
- 5. <u>Desired Pattern of Growth.</u> The proposed amendment will promote the desired pattern for the orderly physical growth of the County and guides development of the County based on the projected population growth with the least amount of natural resource impairment and the efficient expenditure of funds for public services.
  - Staff Comment: There are existing buildings on the property and no change is proposed to the property.

#### **South Valleys Area Plan Findings**

<u>Policy SV.29.1</u>. In order for the Washoe County Planning Commission to recommend the approval of ANY amendment to the South Valleys Area Plan, the following findings must be made:

- a. The amendment will implement the Vision and Character Statement.
  - Staff Comment: The Character Statement includes, "Provides a limited range of housing opportunities complementary to the area's rural and historic character." The amendment will re-establish a residential use that is complementary to the area.
- b. The amendment conforms to all applicable policies of the South Valleys Area Plan for the type of application being considered; the Washoe County Master Plan as amended from time to time; the Regional Water Management Plan as amended from time to time; and the policies of the Truckee Meadows Regional Plan applicable to the amendment under consideration.
  - Staff Comment: The amendment complies with the South Valleys Area Plan, the Washoe County Master Plan, the Regional Water Management Plan and the Truckee Meadows Regional Plan policies.
- c. The amendment will not conflict with or diminish the public's health, safety or welfare, including possible effects upon water quality and quantity.
  - Staff Comment: The proposed change will re-establish the previous master plan designation and regulatory zoning on the parcel.

<u>Policy SV.29.3</u> In order for the Washoe County Planning Commission to recommend approval of an amendment involving a change of land use, the following applicable findings must be made, commensurate with a change in regulatory zone per NRS:

- a. At the time of a land use change application submittal, a study shall be submitted, which has been paid for by the applicant, relative to municipal water, sewer and storm water improvements that clearly identifies the impacts that may accompany such a land use change, and that such needed improvements have been determined to be in substantial compliance with all applicable existing facilities and resource plans for the South Valleys by the Department of Water Resources. For amendments that propose intensified commercial land use, the scale of the intended use has been shown to be consistent with the desired development and vitality of the community, as outlined in the Character Statement and Goal One of the Area Plan.
  - Staff Comment: The amendment is reestablishing the previous land use and no intensification is being proposed.
- b. Washoe County will work to communicate to the providers for transportation, water resources, schools and parks the community's needs as reflected in this plan.
  - Staff Comment: The amendment will not change the community needs on the site.
- c. Any existing development in the South Valleys planning area which is subject to the conditions of a discretionary permit shall continue to comply with all applicable conditions of the discretionary permit during the term of the permit and shall be allowed to continue operation of its permitted activities as approved under the discretionary permit process.
  - Staff Comment: The amendment is not subject to discretionary permit conditions.

#### **Staff Comment on Required Regulatory Zone Amendment Findings**

Washoe County Code Section 110.821.15 requires that all of the following findings be made to the satisfaction of the Washoe County Planning Commission before recommending adoption to the Board of County Commissioners. Staff has completed an analysis of the Regulatory Zone

Amendment application and has determined that the proposal is in compliance with the required findings as follows.

- 1. <u>Consistency with Master Plan</u>. The proposed amendment is in substantial compliance with the policies and action programs of the Master Plan.
  - <u>Staff Comment:</u> The proposed amendment does not conflict with the policies and action programs of the Master Plan.
- 2. <u>Compatible Land Uses.</u> The proposed amendment will provide for land uses compatible with (existing or planned) adjacent land uses, and will not adversely impact the public health, safety or welfare.
  - <u>Staff Comment:</u> The subject site is adjacent to areas that are developed at a similar density to the proposed density.
- 3. Response to Change Conditions; more desirable use. The proposed amendment responds to changed conditions or further studies that have occurred since the plan was adopted by the Board of County Commissioners, and the requested amendment represents a more desirable utilization of land.
  - <u>Staff Comment:</u> The change in the area is the lack of need for this site to remain NDOT ROW and re-establishing the regulatory zoning of GR is appropriate for the site as discussed in the staff report.
- 4. <u>Availability of Facilities.</u> There are or are planned to be adequate transportation, recreation, utility, and other facilities to accommodate the uses and densities permitted by the proposed amendment.
  - <u>Staff Comment:</u> There are adequate transportation, recreation, utility, and other facilities for the site.
- 5. <u>No Adverse Effects.</u> The proposed amendment will not adversely effect the implementation of the policies and action programs of the Washoe County Master Plan.
  - <u>Staff Comment:</u> The proposed amendment will not impact the implementation of the policies and action programs of the Washoe County Master Plan.
- 6. <u>Desired Pattern of Growth.</u> The proposed amendment will promote the desired pattern for the orderly physical growth of the County and guides development of the County based on the projected population growth with the least amount of natural resource impairment and the efficient expenditure of funds for public services.
  - <u>Staff Comment:</u> The proposed amendment will reestablish the land use on the property that was in place before the property was public right-of-way, which promotes the desired pattern of growth in the area.
- 7. <u>Effect on a Military Installation when a Military Installation is required to be noticed.</u> The proposed amendment will not affect the location, purpose and mission of a military installation.
  - <u>Staff Comment:</u> There are no military installations within the required noticing area; therefore this finding does not have to be made.

#### Recommendation

It is recommended that the Washoe County Planning Commission adopt the resolution contained at Exhibit A of this staff report to amend the Master Plan as set forth in Master Plan Amendment Case Number WMPA18-0009. It is further recommended that the Planning

Commission to forward the Master Plan Amendments to the Washoe County Board of County Commissioners for their consideration of adoption. The following motion is provided for your consideration:

#### **Master Plan Amendment Recommended Motions**

#### Initiation

It is recommended that the Washoe County Planning Commission initiate and subsequently recommend approval of the amendment to the Master Plan as set forth in Master Plan Amendment Case Number WMPA18-0009.

#### **Amendment**

I move that, after giving reasoned consideration to the information contained in the staff report and information received during the public hearing, the Washoe County Planning Commission adopt the resolution contained at Exhibit A of this staff report to amend the Master Plan as set forth in Master Plan Amendment Case Number WMPA18-0009 having made the following five findings in accordance with Washoe County Code Section 110.820.15(d) and the findings required by South Valleys Area Plan Policy SV.29.1 and SV.29.3. I further move to certify the resolution and the proposed Master Plan Amendments in WMPA18-0009 as set forth in this staff report for submission to the Washoe County Board of County Commissioners and authorize the chair to sign the resolution on behalf of the Planning Commission.

### Washoe County Development Code Section 110.820.15(d) Master Plan Amendment Findings

- 1. <u>Consistency with Master Plan.</u> The proposed amendment is in substantial compliance with the policies and action programs of the Master Plan.
- Compatible Land Uses. The proposed amendment will provide for land uses compatible
  with (existing or planned) adjacent land uses, and will not adversely impact the public
  health, safety or welfare.
- Response to Change Conditions. The proposed amendment responds to changed conditions or further studies that have occurred since the plan was adopted by the Board of County Commissioners, and the requested amendment represents a more desirable utilization of land.
- 4. <u>Availability of Facilities.</u> There are or are planned to be adequate transportation, recreation, utility, and other facilities to accommodate the uses and densities permitted by the proposed Master Plan designation.
- 5. <u>Desired Pattern of Growth.</u> The proposed amendment will promote the desired pattern for the orderly physical growth of the County and guides development of the County based on the projected population growth with the least amount of natural resource impairment and the efficient expenditure of funds for public services.

## South Valleys Area Plan Findings - Policy SV.29.1 & SV.29.3 (a part of the Master Plan) SV.29.1

- a. The amendment will implement the Vision and Character Statement.
- b. The amendment conforms to all applicable policies of the South Valleys Area Plan for the type of application being considered; the Washoe County Master Plan as amended from time to time; the Regional Water Management Plan as

- amended from time to time; and the policies of the Truckee Meadows Regional Plan applicable to the amendment under consideration.
- c. The amendment will not conflict with or diminish the public's health, safety or welfare, including possible effects upon water quality and quantity.

#### SV.29.3

- a. At the time of a land use change application submittal, a study shall be submitted, which has been paid for by the applicant, relative to municipal water, sewer and storm water improvements that clearly identifies the impacts that may accompany such a land use change, and that such needed improvements have been determined to be in substantial compliance with all applicable existing facilities and resource plans for the South Valleys by the Department of Water Resources. For amendments that propose intensified commercial land use, the scale of the intended use has been shown to be consistent with the desired development and vitality of the community, as outlined in the Character Statement and Goal One of the Area Plan.
- Washoe County will work to communicate to the providers for transportation, water resources, schools and parks the community's needs as reflected in this plan.
- c. Any existing development in the South Valleys planning area which is subject to the conditions of a discretionary permit shall continue to comply with all applicable conditions of the discretionary permit during the term of the permit and shall be allowed to continue operation of its permitted activities as approved under the discretionary permit process.

#### **Regulatory Zone Amendment Recommended Motions**

#### Initiation

It is recommended that the Washoe County Planning Commission initiate and subsequently recommend approval of the amendment to the South Valleys Regulatory Zone Map set forth in Regulatory Zone Amendment Case Number WRZA18-0008.

#### **Amendment**

I move that after giving reasoned consideration to the information contained in the staff report and information received during the public hearing, the Washoe County Planning Commission recommends adoption of the proposed Regulatory Zone Amendment Case Number WRZA18-0008, having made all of the following findings in accordance with Washoe County Code Section 110.821.15(d).

- 1. <u>Consistency with Master Plan.</u> The proposed amendment is in substantial compliance with the policies and action programs of the Master Plan.
- 2. <u>Compatible Land Uses.</u> The proposed amendment will provide for land uses compatible with (existing or planned) adjacent land uses, and will not adversely impact the public health, safety or welfare.
- 3. Response to Change Conditions; more desirable use. The proposed amendment responds to changed conditions or further studies that have occurred since the plan was adopted by the Board of County Commissioners, and the requested amendment represents a more desirable utilization of land.

- 4. <u>Availability of Facilities.</u> There are or are planned to be adequate transportation, recreation, utility, and other facilities to accommodate the uses and densities permitted by the proposed amendment.
- 5. <u>No Adverse Effects</u>. The proposed amendment will not adversely affect the implementation of the policies and action programs of the Washoe County Master Plan.
- 6. <u>Desired Pattern of Growth</u>. The proposed amendment will promote the desired pattern for the orderly physical growth of the County and guides development of the County based on the projected population growth with the least amount of natural resource impairment and the efficient expenditure of funds for public services.
- 7. <u>Effect on a Military Installation When a Military Installation is Required to be Noticed.</u>
  The proposed amendment will not affect the location, purpose and mission of the military installation.

#### **Appeal Process**

Planning Commission action will be effective 10 calendar days after the written decision is filed with the Secretary to the Planning Commission and mailed to the original applicant, unless the action is appealed to the Washoe County Board of County Commissioners, in which case the outcome of the appeal shall be determined by the Washoe County Board of County Commissioners. Any appeal must be filed in writing with the Planning and Building Division within 10 calendar days from the date the written decision is filed with the Secretary to the Planning Commission and mailed to the original applicant.

Property Owner: Michael D & Penny L Sayan, 1142 S Nevada St. #406, Carson City, NV

98701



#### RESOLUTION OF THE WASHOE COUNTY PLANNING COMMISSION

# INITIATING AND RECOMMENDING APPROVAL OF ADOPTING AMENDMENTS TO THE WASHOE COUNTY MASTER PLAN, SOUTH VALLEYS AREA PLAN, MASTER PLAN MAP (WMPA18-0009), AND RECOMMENDING ITS ADOPTION TO THE BOARD OF COUNTY COMMISSIONERS

#### Resolution Number 19-08

Whereas, Master Plan Amendment Case Number WMPA18-0009 came before the Washoe County Planning Commission for a duly noticed public hearing on February 5, 2019; and

Whereas, the Washoe County Planning Commission heard public comment and input from both staff and the public regarding the proposed master plan amendments; and

Whereas, the Washoe County Planning Commission gave reasoned consideration to the information it received regarding the proposed master plan amendments;

Whereas, the Washoe County Planning Commission has made the following findings necessary to support initiation and adoption of the proposed Master Plan Amendment Case Number WMPA18-0009, as set forth in NRS chapter 278 and Washoe County Code Chapter 110 (Development Code), Article 820:

#### Washoe County Code Section 110.820.15 (d) Master Plan Amendment Findings

- 1. <u>Consistency with Master Plan.</u> The proposed amendment is in substantial compliance with the policies and action programs of the Master Plan.
- 2. <u>Compatible Land Uses.</u> The proposed amendment will provide for land uses compatible with (existing or planned) adjacent land uses, and will not adversely impact the public health, safety or welfare.
- 3. Response to Change Conditions. The proposed amendment responds to changed conditions or further studies that have occurred since the plan was adopted by the Board of County Commissioners, and the requested amendment represents a more desirable utilization of land.
- 4. <u>Availability of Facilities.</u> There are or are planned to be adequate transportation, recreation, utility, and other facilities to accommodate the uses and densities permitted by the proposed Master Plan designation.
- 5. <u>Desired Pattern of Growth.</u> The proposed amendment will promote the desired pattern for the orderly physical growth of the County and guides development of the County based on the projected population growth with the least amount of natural resource impairment and the efficient expenditure of funds for public services.

#### South Valleys Area Plan Required Findings

- SV.29.1 In order for the Washoe County Planning Commission to recommend the approval of an amendment to the South Valleys Area Plan, the following findings must be made:
  - a. The amendment will implement the Vision and Character Statement.
  - b. The amendment conforms to all applicable policies of the South Valleys Area Plan for the type of application being considered; the Washoe County Master Plan as amended from time to time; the Regional Water Management Plan as amended from time to time; and the policies of the Truckee Meadows Regional Plan applicable to the amendment under consideration.
  - c. The amendment will not conflict with or diminish the public's health, safety or welfare, including possible effects upon water quality and quantity.

#### SV.29.3

- a. At the time of a land use change application submittal, a study shall be submitted, which has been paid for by the applicant, relative to municipal water, sewer and storm water improvements that clearly identifies the impacts that may accompany such a land use change, and that such needed improvements have been determined to be in substantial compliance with all applicable existing facilities and resource plans for the South Valleys by the Department of Water Resources. For amendments that propose intensified commercial land use, the scale of the intended use has been shown to be consistent with the desired development and vitality of the community, as outlined in the Character Statement and Goal One of the Area Plan.
- b. Washoe County will work to communicate to the providers for transportation, water resources, schools and parks the community's needs as reflected in this plan.
- c. Any existing development in the South Valleys planning area which is subject to the conditions of a discretionary permit shall continue to comply with all applicable conditions of the discretionary permit during the term of the permit and shall be allowed to continue operation of its permitted activities as approved under the discretionary permit process.

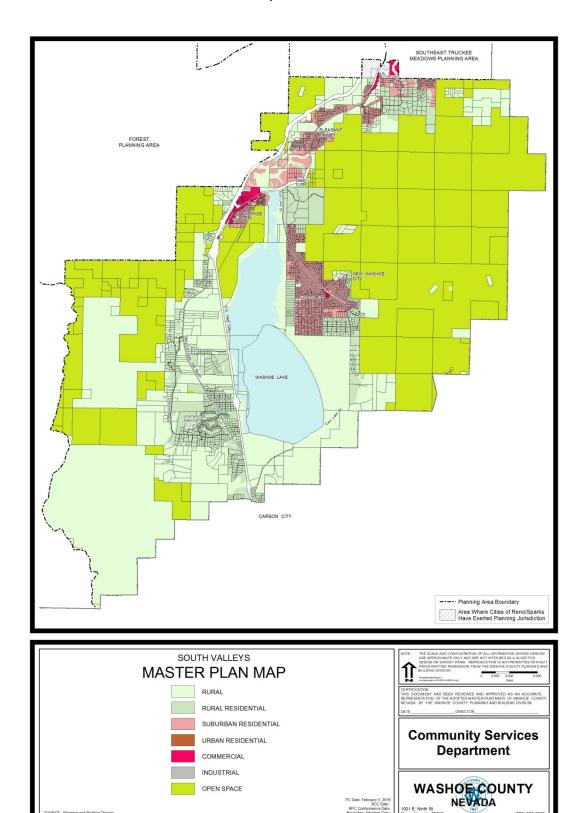
Now, therefore, be it resolved that pursuant to NRS 278.210(3):

- (1) Subject to adoption by the Washoe County Board of County Commissioners and a finding of conformance with the Truckee Meadows Regional Plan, the Washoe County Planning Commission does hereby adopt Master Plan Amendment Case Number WMPA18-0009, comprised of the map as included at Exhibit A to this resolution, descriptive matter and other matter intended to constitute the amendments as submitted at the public hearing noted above; and,
- (2) To the extent allowed by law, this approval is subject to the conditions adopted by the Planning Commission at the public hearing noted above.

A certified copy of this resolution shall be submitted to the Washoe County Board of County Commissioners and any appropriate reviewing agencies in accordance with NRS 278.220.

ADOPTED on February 5, 2019	
	WASHOE COUNTY PLANNING COMMISSION
ATTEST:	
Trevor Lloyd, Secretary	Sarah Chvilicek, Chair
Attaches aut. Eulidit A. Cauth Vallay Area Di	on Master Dien Man
Attachment: Exhibit A - South Valley Area Pl	an waster Pian wap

#### Exhibit A, WMPA18-0009





#### RESOLUTION OF THE WASHOE COUNTY PLANNING COMMISSION

## INITIATING AND RECOMMENDING ADOPTION OF REGULATORY ZONE AMENDMENT CASE NUMBER WRZA18-0008 AND THE AMENDED SOUTH VALLEYS REGULATORY ZONE MAP

#### Resolution Number 19-07

Whereas Regulatory Zone Amendment Case Number WRZA18-0008 came before the Washoe County Planning Commission for a duly noticed public hearing on February 5, 2019; and

Whereas the Washoe County Planning Commission heard public comment and input from staff regarding the proposed Regulatory Zone Amendment; and

Whereas the Washoe County Planning Commission has given reasoned consideration to the information it has received regarding the proposed Regulatory Zone Amendment; and

Whereas the Washoe County Planning Commission has made the findings necessary to support initiation and adoption of this proposed Regulatory Zone Amendment as set forth in NRS Chapter 278 and Washoe County Code Chapter 110, Article 821, Amendment of Regulatory Zone;

Whereas the proposed Regulatory Zone Amendment shall be recommended for initiation and adoption pending initiation and adoption of the accompanying proposed Master Plan Amendment (WMPA18-0009) by the Washoe County Board of County Commissioners and a finding of conformance by the Truckee Meadows Regional Planning Commission; and

Whereas, pursuant to Washoe County Code Section 110.821.15(d), in making this recommendation, the Washoe County Planning Commission finds this proposed Regulatory Zone Amendment:

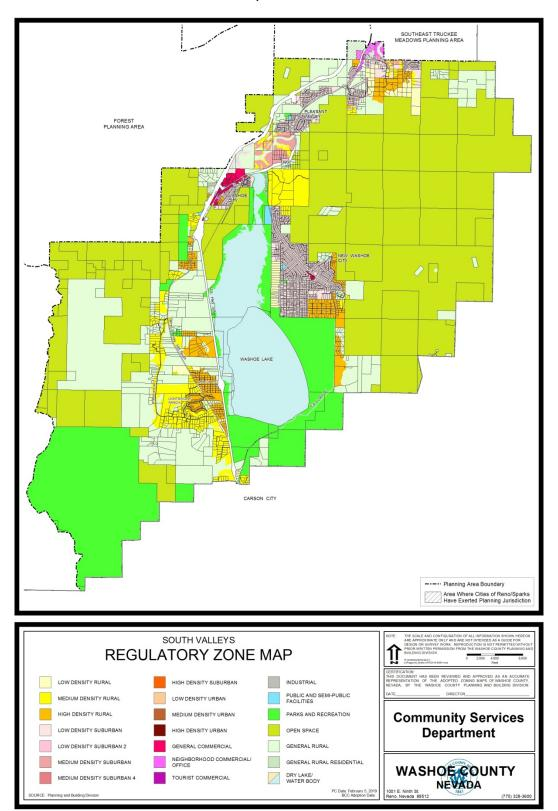
- 1. <u>Consistency with Master Plan.</u> The proposed amendment is in substantial compliance with the policies and action programs of the Master Plan;
- 2. <u>Compatible Land Uses.</u> The proposed amendment will provide for land uses compatible with (existing or planned) adjacent land uses, and will not adversely impact the public health, safety or welfare;
- 3. Response to Change Conditions; more desirable use. The proposed amendment responds to changed conditions or further studies that have occurred since the plan was initiated and adopted by the Board of County Commissioners, and the requested amendment represents a more desirable utilization of land;
- 4. <u>Availability of Facilities.</u> There are or are planned to be adequate transportation, recreation, utility, and other facilities to accommodate the uses and densities permitted by the proposed amendment;

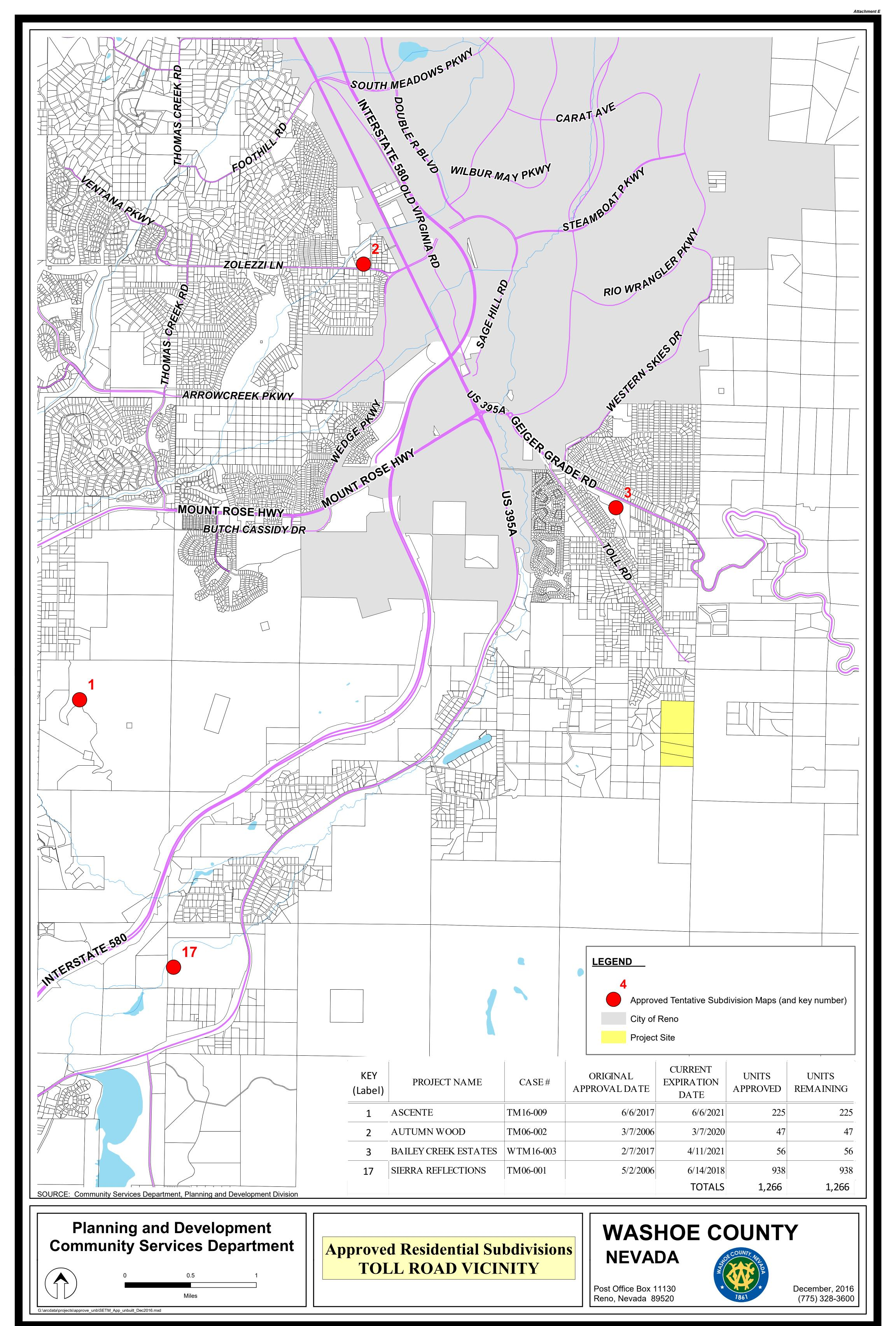
- 5. <u>No Adverse Effects.</u> The proposed amendment will not adversely effect the implementation of the policies and action programs of the Washoe County Master Plan,
- 6. <u>Desired Pattern of Growth.</u> The proposed amendment will promote the desired pattern for the orderly physical growth of the County and guides development of the County based on the projected population growth with the least amount of natural resource impairment and the efficient expenditure of funds for public services; and
- 7. <u>Effect on a Military Installation When a Military Installation is Required to be Noticed.</u> The proposed amendment will not affect the location, purpose and mission of the military installation.

Now, therefore, be it resolved that the Washoe County Planning Commission does hereby recommend adoption of Regulatory Zone Amendment Case Number WRZA18-0008 and the amended South Valleys Area Plan Regulatory Zone Map included as Exhibit A to this resolution to the Washoe County Board of County Commissioners.

ADOPTED on February 5, 2019.	
	WASHOE COUNTY PLANNING COMMISSION
ATTEST:	
Trevor Lloyd, Secretary	Sarah Chvilicek, Chair
Attachment: Exhibit A – South Valleys A	Area Plan Regulatory Zone Map

#### Exhibit A, WRZA18-0008





890

Adj. to APN:046-051-25 Projects: QF-395-2(17)

EB-STP-NH-395-2(017)

E.A.: 71323

Parcel: U-395-WA-007.758XS1

Surplus No.: SUR 16-11

AFTER RECORDING RETURN TO: NEVADA DEPT. OF TRANSPORTATION RIGHT-OF-WAY DIVISION ATTN: STAFF SPECIALIST, PM 1263 S. STEWART ST. CARSON CITY, NV. 89712

MAIL TAX STATEMENTS TO: MICHAEL DENNIS & PENNY SAYAN 1142 S NEVADA STREET # 406 CARSON CITY, NV 89701

LEGAL DESCRIPTION PREPARED BY: JEFF HENKELMAN **NEVADA DEPT. OF TRANSPORTATION** RIGHT-OF-WAY DIVISION 1263 S. STEWART ST. CARSON CITY, NV. 89712

#### QUITCLAIM DEED

THIS DEED, made this 19+4 day of between the STATE OF NEVADA, acting by and through its Department of Transportation, hereinafter called "GRANTOR", and MICHAEL DENNIS SAYAN AND PENNY LYNN SAYAN, as joint tenants with right of survivorship, hereinafter called "GRANTEE",

#### WITNESSETH:

That said GRANTOR, for and in consideration of the sum of ONE DOLLAR (\$1.00), lawful money of the United States of America and other good and valuable consideration. the receipt whereof is hereby acknowledged, and acting in accordance with the provisions of Chapter 408 of the Nevada Revised Statutes, does hereby remise, release and forever quitclaim unto the said GRANTEE all of the right, title and fee interest of said GRANTOR in and to that certain real property situate, lying and being in the County of Washoe, State of Nevada and more particularly described as being a portion of the W 1/2 of the NW 1/4 of Section 26, T. 17 N., R. 19 E., M.D.M., and further described as being a portion of Parcel 2 as shown on that certain PARCEL MAP for MICHAEL D. and PEGGY L. SAYAN and MYRON G. SAYAN filed for record on September 10, 1987, in the Official Records of Washoe County, Nevada, as File No. 1191340, and more fully described by metes and bounds as follows:

Page 1 of 4



Page 1 of 7

BEGINNING at a point on the left or northwesterly right-of-way line of US-395A and the right or southeasterly right-of-way line of IR-580, 80.00 feet left of and measured radially to the centerline of US-395A at Highway Engineer's Station "Ge" 50+92.86 P.O.C.; said point of beginning being further described as bearing S. 45°25'27" W. a distance of 2,280.48 feet from a GLO brass cap stamped "S23/26, T17N R19E", shown and delineated as "FD. BRASS CAP" on that certain FIRST PARCEL MAP FOR ALBERT W. DYER, ETAL filed for record on May 15,1996, in the Official Records of Washoe County, Nevada, as File No. 1994771; thence along said right-of-way line of IR-580 the following eight (8) courses and distances:

- 1) S. 38°21'14" W. 67.15 feet;
- 2) S. 45°45'51" W. 72.21 feet;
- 3) from a tangent which bears the last described course, curving to the right with a radius of 75.00 feet, through an angle of 72°07'29", an arc distance of 94.41 feet;
- 4) N. 62°06'40" W. 69.31 feet;
- 5) N. 15°17'01" E. 137.63 feet;
- 6) S. 74°53'58" E. 53.41 feet;
- 7) N. 28°44'07" E. 586.72 feet;
- 8) S. 65°32'00" E. 150.64 feet to said northwesterly right-of-way line of US-395A;

thence S. 28°53'59" W., along said right-of-way line of US-395A, a distance of 405.63 feet; thence from a tangent which bears the last described course, curving to the left continuing along said right-of-way line of US-395A, with a radius of 2,980.00 feet, through an angle of 2°52'28", an arc distance of 149.50 feet to the point of beginning; said parcel contains an area of 2.56 acres (111,524 square feet).

SUBJECT TO any and all existing utilities, whether of record or not.

The above described parcel is delineated and identified as Parcel U-395-WA-007.758 XS1, on EXHIBIT "A" and EXHIBIT "B", attached hereto and made a part hereof.

RESERVING unto the GRANTOR a permanent easement for access over and across the above described parcel. Said permanent easement is further described by metes and bounds as follows:

BEGINNING at a point on the left or northwesterly right-of-way line of US-395A and the right or southeasterly right-of-way line of IR-580, 80.00 feet left of and measured radially to the centerline of US-395A at Highway Engineer's Station "Ge" 50+92.86 P.O.C.; thence along said right-of-way line of IR-580 the following five (5) courses and distances:

- 1) S. 38°21'14" W. 67.15 feet;
- 2) S. 45°45'51" W. 72.21 feet;
- 3) from a tangent which bears the last described course, curving to the right with a radius of 75.00 feet, through an angle of 72°07'29", an arc distance of 94.41 feet;
- 4) N. 62°06'40" W. 69.31 feet;
- 5) N. 15°17'01" E. 12.30 feet;

thence the following eight (8) courses and distances:

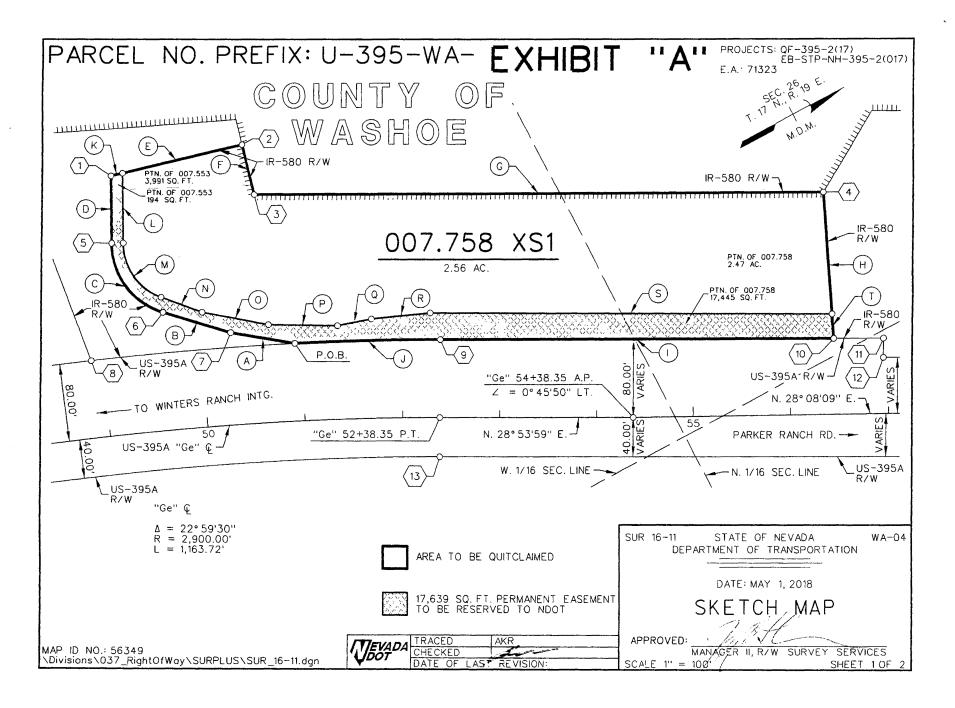
- 1) S. 62°06'40" E. 71.99 feet;
- 2) from a tangent which bears the last described course, curving to the left with a radius of 60.00 feet, through an angle of 68°49'05", an arc distance of 72.07 feet;
- 3) N. 49°04'16" E. 44.52 feet;
- 4) N. 39°37'17" E. 69.01 feet;
- 5) N. 29°50'52" E. 71.07 feet;
- 6) N. 17°46'20" E. 35.55 feet;
- 7) N. 23°10'17" E. 60.74 feet;
- 8) N. 29°12'08" E. 414.44 feet to the northeasterly right-of-way line of said IR-580;

thence S. 65°32'00" E., along said northeasterly right-of-way line, a distance of 25.08 feet to said northwesterly right-of-way line of US-395A; thence S. 28°53'59" W., along said right-of-way line of US-395A, a distance of 405.63 feet; thence from a tangent which bears the last described course, curving to the left continuing along said right-of-way line of US-395A, with a radius of 2,980.00 feet, through an angle of 2°52'28", an arc distance of 149.50 feet to the point of beginning; said permanent easement contains an area of 17,639 square feet (0.40 acres).

The Basis of Bearing for this description is the NEVADA STATE PLANE COORDINATE SYSTEM, NAD 83/94 DATUM, West Zone as determined by the State of Nevada, Department of Transportation.

IN WITNESS WHEREOF, the said GRANTOR has caused these presents to be executed and its seal to be hereunto affixed the day and year first above written.

S T A T E	STATE OF NEVADA, acting by and through its DEPARTMENT OF TRANSPORTATION  Cole Mortensen Tolk Director
E A L	REVIEWED AND RECOMMENDED BY:  , District Engineer  Ruth Borrelli, Chief Right-of-Way Agent
STATE OF NEVADA CARSON CITY	APPROVED FOR LEGALITY AND FORM:  1000 S F Hollow Deputy Attorney General
On this day of personally appeared before me, the ur State of Nevada, personally known (or proved) t of the Department of Transportation of instrument for the Nevada Department Revised Statutes, 408.205; that he affi seal of said Department; and that said	ndersigned, a Notary Public in and for Carson City, Hensen  o me to be the Assistant Director the State of Nevada who subscribed to the above of Transportation under authorization of Nevada rms that the seal affixed to said instrument is the instrument was executed for the Nevada and voluntarily and for the uses and purposes therein
S E VIRGINIA R. FROBES NOTARY PUBLIC STATE OF NEVADA L No. 13-11807-12 My Appt. Exp. Oct. 4, 2021	IN WITNESS WHEREOF I have hereunto set my hand and affixed my official seal the day and year in this certificate first above written.
D18-103	7



## PARCEL NO. PREFIX: U-395-WA- EXHIBIT "B" PROJECTS: QF-395-2(17) EA: 71323

EB-STP-NH-395-2(017)

#### PERMANENT EASEMENT

P.O.B. = 80.00' LT. "Ge" 50+92.86 P.O.C. TIE: S. 45° 25'27" W. - 2.280.48' FROM THE N 1/4 COR. SEC. 26, T. 17 N., R. 19 E., M.D.M.

- (A) S. 38° 21'14" W. 67.15'
- S. 45° 45'51" W. 72.21'
  - $\Delta = 72^{\circ} 07'29''$
- (C)R = 75.00
  - L = 94.41'
- N. 62° 06'40" W. 69.31
- N. 15° 17'01" E. 12.30"
- S. 62° 06'40"E. 71.99"
- $\Delta = 68^{\circ} 49'05''$
- R = 60.00
  - L = 72.07
- N. 49° 04'16" E. 44.52'
- N. 39° 37'17" E. 69.01'
- N. 29° 50'52" E. 71.07'
- N. 17° 46'20" E. 35.55'
- N. 23° 10'17" E. 60.74'
- N. 29° 12'08" E. 414,44'
- S. 65° 32'00" E. 25.08
- S. 28° 53'59" W. 405.63'
- $\Delta = 2^{\circ} 52'28''$
- $R = 2.980.00^{\circ}$ 
  - L = 149.50'

### 007.758 XS1

P.O.B. = 80.00'LT. "Ge" 50+92.86 P.O.C. TIE: S. 45° 25'27" W. - 2,280.48' FROM THE N 1/4 COR. SEC. 26, T. 17 N., R. 19 E., M.D.M.

- S. 38° 21'14" W. 67.15'
- S. 45° 45'51" W. 72.21'
- $\Delta = 72^{\circ} 07'29''$
- R = 75.00
- L = 94.41
- N. 62° 06'40" W. 69.31'
- N. 15° 17'01" E. 137.63'
- S. 74° 53'58" E. 53.41
- N. 28° 44'07" E. 586.72'
- S. 65° 32'00" E. 150.64"
- S. 28° 53'59" W. 405.63'
- $\Delta = 2^{\circ}52'28''$
- $R = 2.980.00^{\circ}$ L = 149.50'

#### **OFFSETS** ROW

- 266,21' LT. "Ge" 49+27.03 P.O.C.
- 287.01' LT. "Ge" 50+51.25 P.O.C.
- 234.44' LT. "Ge" 50+59.91 P.O.C.
- 227.59'LT. "Ge" 56+35.38 P.O.T.
- 197.18' LT, "Ge" 49+21.22 P.O.C.
- 121.68' LT. "Ge" 49+64.62 P.O.C.
- 95.06' LT. "Ge" 50+29.33 P.O.C.
- 80.00'LT, "Ge" 48+88.78 P.O.C.
- 80.00'LT. "Ge" 52+38.35 P.T.
- 77.25' LT. "Ge" 56+45.02 P.O.T.
- 76.58' LT. "Ge" 56+95.58 P.O.T.
- 56.58' LT. "Ge" 56+95.31 P.O.T.
- 40.00' RT. "Ge" 52+38.35 P.T.

SUR 16-11 STATE OF NEVADA DEPARTMENT OF TRANSPORTATION

WA-04

DATE: MAY 1, 2018

SCALE 1" = 100"/

MANAGÉR II, R/W SURVEY SERVICES SHEET 2 OF 2

MAP ID NO.: 56349 \Divisions\037\_RightOfWay\SURPLUS\SUR\_16-11.dgn

CHECKED

DATE OF LAST REVIS



## WASHOE COUNTY RECORDER

OFFICE OF THE COUNTY RECORDER LAWRENCE R. BURTNESS, RECORDER

**1001 E. NINTH STREET POST OFFICE BOX 11130**RENO, NEVADA 89520-0027
PHONE (775) 328-3661
FAX (775) 325-8010

#### **LEGIBILITY NOTICE**

The Washoe County Recorder's Office has determined that the attached document may not be suitable for recording by the method used by the Recorder to preserve the Recorder's records. The customer was advised that copies reproduced from the recorded document would not be legible. However, the customer demanded that the document be recorded without delay as the parties rights may be adversely affected because of a delay in recording. Therefore, pursuant to NRS 247.120 (3), the County Recorder accepted the document conditionally, based on the undersigned's representation (1) that a suitable copy will be submitted at a later date (2) it is impossible or impracticable to submit a more suitable copy.

By my signing below, I acknowledge that I have been advised that once the document has been microfilmed it may not reproduce a legible copy.

Date

#### **DECLARATION OF VALUE**

	Instrument #
Full Value of Property Interest Conveyed  Less Assumed Liens & Encumbrances  Taxable Value (NRS 375.010)  Real Property Transfer Tax Due  If exempt, state reason. NRS 375.090, Section # 2  Iransfer to Salt of Alvada Lept (	\$ 2168626 \$ 8 26 \$ S Explain
INDIVIDUAL  Under penalty of perjury, I hereby declare that the above statements are correct.	ESCROW HOLDER  Under penalty of perjury, I hereby declare that the above statements are correct to the best of my knowledge based upon the information available to me in the documents
Signature of Declarant	contained in the escrow file.  Why July
Name (Please Print)  Address  City State Zip	Signature of Declarant  LUAMO HOLEV  Name (Please Print)  187403 LH  Escrow Number  1St American THE  Firm Name  AN SO MEANUS HOLL HAN)

AP11-8

Escrow No. 187403LH

#### 2168626

Project: SPSR-430(7)

E.A. 72207

Parcel: S-430-WA-000.818

Underlying Fee

1263 S. Stewart St.
Carson City, Nevada 89712
Ptn. of S.R. 430 (Carson-Reno Highway)

#### QUITCLAIM DEED

THIS DEED, made this 33 day of Ascender, 19
97, between DENNIS and PENNY SAYAN, husband and wife, as to an undivided one-half interest and DENNIS SAYAN AND PENNY SAYAN, husband and wife, as Joint Tenants, as to an undivided one-half interest, hereinafter called GRANTOR, and the STATE OF NEVADA, acting by and through its Department of Transportation, hereinafter called GRANTEE,

#### WITNESSETH:

That the GRANTOR, for and in consideration of the sum of ONE DOLLAR (\$1.00) lawful money of the United States of America and other good and valuable consideration, the receipt whereof is hereby acknowledged, does hereby remise, release and forever quitclaim unto the GRANTEE and to its assigns forever, for those purposes as contained in Chapter 408 of the Nevada Revised Statutes, all of GRANTOR'S right, title and interest in and to that certain real property; said real property situate, lying and being in the County of Washoe, State of Nevada, and more particularly described as being a portion of the NW 1/4 of Section 26, the SE 1/4 of the SW 1/4 and the W 1/2 of the SE 1/4 and the NE 1/4 of the SE 1/4 and the SE 1/4 of the NE 1/4 of Section 23, T. 17 N., R. 19 E., M.D.M.; being a parcel or strip of land varying in width, varying on each side of the surveyed highway centerline of S.R. 430 (Carson-Reno Highway) between Highway Engineer's Stations "G3" 41+92.49 P.O.C. and "G" 113+45.51 P.O.T., which centerline is more fully described as follows, to wit:

BEGINNING at Highway Engineer's Station
"G3" 41+92.49 P.O.C. on the centerline of S.R. 430
(Carson-Reno Highway); said point of beginning further
described as bearing S. 38°38'32" W. a distance of
2,874.75 feet (876.226 meters) from the north quarter
corner of Section 26, T. 17 N., R. 19 E., M.D.M.;
thence along said centerline the following eight (8)
courses and distances:

1) from a tangent which bears N. 13°54'18" E., curving to the right with a radius of 3,600 feet (1097.282

meters), through an angle of 17°41'17", an arc distance of 1,111.37 feet (338.746 meters);

- 2) N. 31°35'35" E. 1,217.86 feet (371.204 meters);
- from a tangent which bears the last described course, curving to the left with a radius of 15,000 feet (4572.009 meters), through an angle of 1°44'36", an arc distance of 456.40 feet (139.111 meters);
- 4) N. 29°50′59" E. 1,567.84 feet (477.878 meters);
- from a tangent which bears the last described course, curving to the right with a radius of 2,000 feet (609.601 meters), through an angle of 26°55'29", an arc distance of 939.85 feet (286.467 meters);
- 6) N. 56°46′28" E. 806.51 feet (245.825 meters) to Highway Engineer's Station "G2" 103+00.00 Δ:;
- 7) N. 56°17'49" E. 720.00 feet (219.456 meters) to Highway Engineer's Station Equation "G2" 110+20.00 \(\alpha\) = "G" 110+20.00 P.O.T.;
- 8) N. 56°46'28" E. 325.51 feet (99.216 meters) to Highway Engineer's Station "G" 113+45.51 P.O.T., the point of ending;

said point of ending further described as bearing N. 20°12'50" W. a distance of 700.97 feet (213.656 meters) from the east quarter corner of Section 23, T. 17 N., R. 19 E., M.D.M.

It is the intent of this instrument to convey and quitclaim any and all interest the GRANTOR may have in and to S.R. 430 (Carson-Reno Highway).

TOGETHER with all and singular the tenements, hereditaments and appurtenances thereunto belonging, or in anywise appertaining, and the reversion and reversions, remainder and remainders, rents, issues and profits thereof; with the exception of any and all reservations as are previously hereinabove expressly excepted from this conveyance.

TO HAVE AND TO HOLD all and singular the said real property, together with the appurtenances, unto the said GRANTEE and to any heirs, successors and assigns forever.

IN WITNESS WHEREOF said GRANTOR has hereunto signed on the day and year first above written  DENNIS SAYAN  PENNY SAYAN
STATE OF NEVADA )
on this 33 day of Ollmber, 1997, personally appeared before me, the undersigned, a Notary Public in and for the 1944 of Washoe, State of Nevada,
Dennie sainh + Panni Sava
personally known (or proved) to me to
be the person $\leq$ whose name is subscribed to the above instrument and who acknowledged to me that $\downarrow$ he $\checkmark$ executed the same freely and voluntarily and for the uses and purposes thereby mentioned.
IN WITNESS WHEREOF I have hereunto set  my hand and affixed my official seal  the day and year in this certificate  first above written.
Such a. Willen



2168626

JAN 0 7 1998

OFFICIAL RECORDS, WASHOE COUNTY, NEVADA
RECORDS TITLE COMPANY OF NEVADA
COUNTY FROM PRICE CONTY FROM PRICE COUNTY FROM PRICE

#### **DECLARATION OF VALUE**

	Instrument #
Full Value of Property Interest Conveyed  Less Assumed Liens & Encumbrances  Taxable Value (NRS 375.010)  Real Property Transfer Tax Due  If exempt, state reason. NRS 375.090, Section  Transfer To State Meman - Le	\$
INDIVIDUAL	ESCROW HOLDER
Under penalty of perjury, I hereby declare that the above statements are correct.	Under penalty of perjury, I hereby declare that the above statements are correct to the best of my knowledge based upon the information available to me in the documents contained in the escrow file.
Signature of Declarant	lugar Lock
Name (Please Print)  Address	Signature of Declarant  Lugno Hole  Name (Please Print)  197403 Lt
City State Zip	Escrow Number  Firm Name  Soo S. Manual Hay  Address  City State Zip

2168627

RPH-D

Escrow No. 187403LH 1263 S. Stewart St. Carson City, Nevada 89712 All of APN 46-051-23 Project: QF-395-2(17)

E.A. 71323

Parcel: U-395-WA-007.758

DEED

THIS DEED, made this 33 day of Assemble 1997, between DENNIS and PENNY SAYAN, husband and wire, as to an undivided one-half interest and DENNIS SAYAN AND PENNY SAYAN, husband and wife, as Joint Tenants, as to an undivided one-half interest, hereinafter called GRANTOR, and the STATE OF NEVADA, acting by and through its Department of Transportation, hereinafter called GRANTEE,

#### WITNESSETH:

That the GRANTOR, for and in consideration of the sum of ONE DOLLAR (\$1.00), lawful money of the United States of America, and other good and valuable consideration, the receipt whereof is hereby acknowledged, does by these presents grant, bargain, and sell unto the GRANTEE and to its assigns forever, for those purposes as contained in Chapter 408 of the Nevada Revised Statutes, all that certain real property of GRANTOR, said real property situate, lying and being in the County of Washoe, State of Nevada, and more particularly described as being a portion of the SW 1/4 of the NW 1/4, and the N 1/2 of the NW 1/4 of Section 26, T. 17 N., R. 19 E., M.D.M., and further described as being a portion of PARCEL 2, shown on PARCEL MAP for MICHAEL D. and PEGGY L. SAYAN and MYRON G. SAYAN, FILE NO. 1191340, according to the map filed on September 10, 1987, Official Records of Washoe County, Nevada, as Parcel Map No. 2186, and more fully described by metes and bounds as follows, to wit:

BEGINNING at a point on the right or easterly right-of-way line of U.S. 395 Freeway and the southerly boundary line of PARCEL 2 shown on that certain PARCEL MAP for MICHAEL D. and PEGGY L. SAYAN and MYRON G. SAYAN, FILE NO. 1191340, filed for record on September 10, 1987, Official Records of Washoe County, Nevada, as Parcel Map No. 2186, 96.00 feet right of and measured radially from Highway Engineer's Station "SN" 55+69.90 P.O.C.; said point of beginning further described as bearing S. 46°55'04" W. a distance of 2,586.22 feet from the north quarter corner of Section 26, T. 17 N., R. 19 E., M.D.M.; thence from a tangent which bears N. 24°48'37" E., curving to the right along the former easterly right-of-way line of said U.S. 395 Freeway, with a radius of 4,850 feet, through an angle of 2°37'01", an arc distance of 221.52 feet to a point; thence N. 27°25'38" E., along said former easterly right-of-way line, a distance of 879.08 feet to a point

on the northerly boundary line of said PARCEL 2; thence S. 62°06'19" E., along said northerly boundary line of PARCEL 2, a distance of 201.05 feet to the northeast corner of said PARCEL 2, the last 172.05 feet being coincident with said easterly right-of-way line of U.S. 395 Freeway; thence S. 28°53'58" W., along the easterly boundary line of said PARCEL 2, which is coincident with said easterly right-of-way line, a distance of 224.70 feet to a point on the left or westerly right-of-way line of S.R. 430 (Carson-Reno Highway); thence along said U.S. 395 Freeway and S.R. 430 right-of-way lines, which are coincident with the easterly boundary line of said PARCEL 2, the following three (3) courses and distances:

- 1) N. 61°06'02" W. 20.00 feet;
- 2) S. 28°53′58" W. 456.19 feet;
- from a tangent which bears the last described course, curving to the left with a radius of 2,980 feet, through an angle of 6°54'23", an arc distance of 359.21 feet to the southeast corner of said PARCEL 2;

thence N. 81°54'07" W., along said southerly boundary line of PARCEL 2, which is coincident with said easterly right-of-way line of U.S. 395 Freeway, a distance of 181.13 feet to the point of beginning; said parcel contains an area of 4.28 acres (186,505 square feet).

TOGETHER with all and singular the tenements, hereditaments and appurtenances thereunto belonging, or in anywise appertaining, and the reversion and reversions, remainder and remainders, rents, issues and profits thereof; with the exception of any and all reservations as are previously hereinabove expressly excepted from this conveyance.

TO HAVE AND TO HOLD all and singular the said real property, together with the appurtenances, unto the said GRANTEE and to any heirs, successors and assigns forever.

dav.	IN	WITNESS WHEREOF year first above	said GRANTOR has hereunto signed on	the
uug	uu	log Tilbs good		
			DENNIS SAYAN	
			PENNY SAYAN	

STATE OF NEVADA SS. COUNTY OF Washoe 23 day of Wecember On this personally appeared before me, the undersigned, a Notary Public in and for the , State of Nevada, personally known (or proved) to me to be the person g whose name is subscribed to the above instrument and who acknowledged to me that  $\underline{+}$  he $\underline{\vee}$  executed the same freely and voluntarily and for the uses and /purposes thereby mentioned. S IN WITNESS WHEREOF I have hereunto set E my hand and affixed my official seal the day A and year in this certificate first above written.



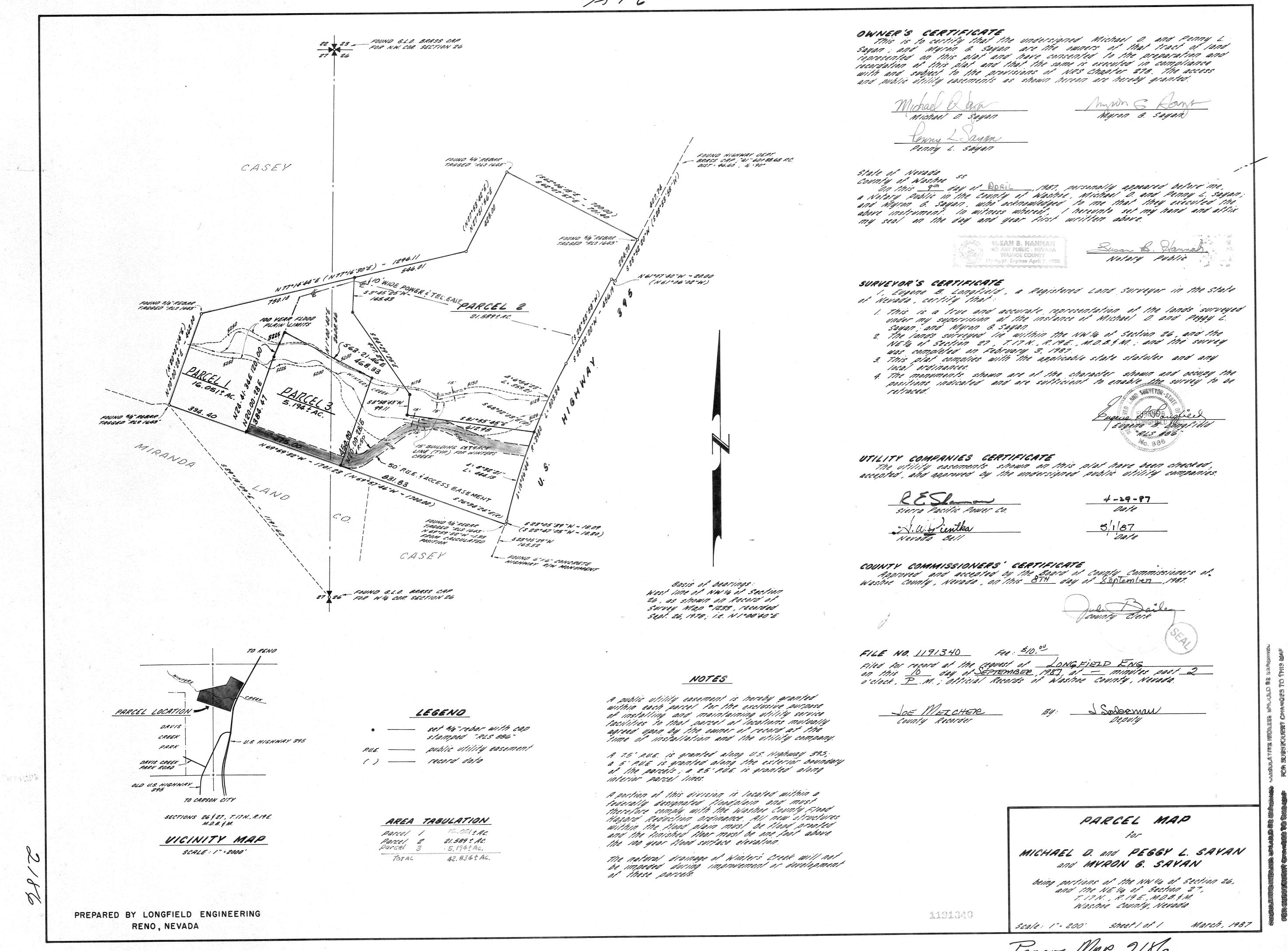


2168627

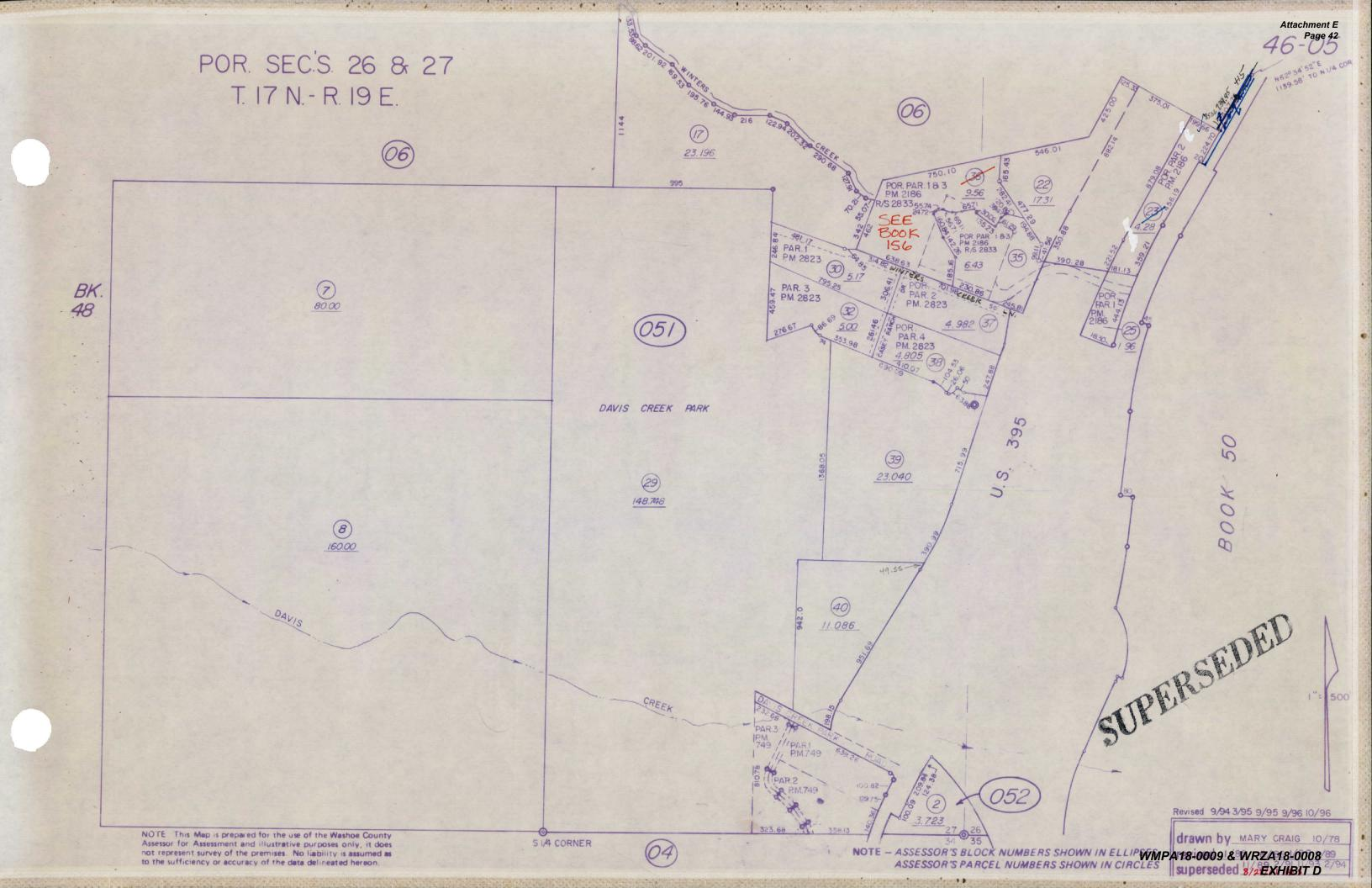
2:00 M

JAN 0 7 1998

OFFICIAL RECORDS, WASHOE COUNTY, NEVADA
Record Requested by
FIRST AMERICAN TITLE COMPANY OF NEVADA
COUNTY RECORDER
FEE DEPUTY



TARCER MAP 2/86



Situs & Keyline Description: 1135 US HIGHWAY 395 S WASHOE COUNTY FR SEC 26 TWP 17 RGE 19

Code

100

Description

Vacant, other or unknown

Zone

os

This information is for use by the Washoe County Assessor for assessment purposes only.

Units

113.15 AC

Type Type

Price

1,000.00

Owner & Mailing Address: UNITED STATES OF AMERICA NONE RENO, NV 00000

#### WASHOE COUNTY APPRAISAL RECORD APN: 050-210-37 2019

**Land Notes** 

WMPA18-0009 & WRZA18-0008

EXHIBIT D

Card 1 of 2

Attachment E Page 43

					KLI	NO, INV	0000			T Di		^			2/0040	A OTIVE		5 IDVV O	
										Tax Dis	trict: 4000			printed: 12/0		ACTIVE	5930.2		
					ON HISTOI								LUE SUI			base	Roll Year	Prior % Complete	% Complete
Roll		xable	Land	Taxal		mproveme		Total	Total		ry Valuation	n	Buil	ding Level C	PRC	D			
Year	L	Land	New	Improve	ments	New		Taxable	Assessed		ng Value								
2019 VN		113,14 113,14		0	0		0	113,14 113,14			Feature Val	lue							
2018 FV 2017 FV		113,14					113,14		2					,149	-				
2017 FV 2016 FV		113,14		0	١		0	113,14			le Value			113	,149			Reopen	Code:
2010 FV 2015 FV		113,14		0	١		0	113,14			otion			113	,149	-		теорен	Code.
2014 FV		113,14		ol .	ő		Ö	113,14				F	LAGS					Reappraisal	
2013 FV		113,14	.9	0	0		0	113,14	9 39,60	2	Туре			Value		L		. touppraiou.	
2012 FV		113,14	.9	0	0		0	113,14					NFM	1					
2011 FV		113,14		0	0		0	113,14		2	ble for 1		NO				NC / C	New Land	New Sketch
2010 FV		113,10		0	0		0	113,10		٠- ا			- 1				,		
2009 FV			0	0		0	96,13		· /	Cap Percei	ntage	0				5	5.		
2008 FV	2	2,828,70	0	0	0		0	2,828,70	0 990,04	5 Revis	sit		PPID				By:	Date:	
		BUILDIN	G DETAILS		В	UILDING F	EATURES	S AND ADJ	USTMENTS					BUILDING SU	B-AREAS			BUILDING (	COST SUMMARY
		Code	Description		Category				Units	Code		De	scription	1	Yr Blt	Units	Cost New	Tot Lump Sum Adj	26,657
Туре		RES	Residentia	al	Plumbin	g Fixtur	es		1	1 1FL	1FLR - I	FIRST F	TIOOR			1.802	152,954	Sub Area-RCN	203,517
Occupand	cy	004	Conversion	n ~		pliance			1	1 GRA	GARA - C			3D		208		% Incomplete	100
Story/Fran	-	01	SINGLE STO		Units				<b>I</b>	1 PRM			OOF MET			595	1		43.50
Quality	5	25	Fair-Avera		Bath - 1	D111			1	2 STR				IAL			1		203,517
Quanty		123			Bath - I				1	1		STORAGE		_		90	1		203,317
Year Bui	It W	VAY		Year of dn/Remodel	Baun - I	ndll				1 WDW	WDK1 - V	WOOD DE	CK WOOI	)		595	7,443		0
1990		.990	0 Aut		7													Sub Area DRC	-
1000			ARACTERISTICS		1													Additive DRC	0
Catamani	DUILI	Code			-													Total DRC	
Category	_	Code	Туре	%	4													Override	
Ext. Wal		2	PLYWOOD/FR ~	100														Cost Code	89502
Roof Cov		8	METAL ~ METAL		1													PROPERTY C	HARACTERISTICS
Base		1	MS FLOOR ADJ	100	1													Special Prop Code	United States of
Heating	Type	11	FA/AC ~	100	Baco Date	e Adjustm	ont		Adj.									Water	None
Sub Floo	or	2	WOOD	100	-		CIIL			_								Sewer	None
Energy		3	MODERATE ~	100	CCM SFR				1.0500									Street	Paved
Foundati	.on	3	MODERATE ~	100	Local Re	eno Fram	e		1.0500	0									
Seismic		1	SEISMIC FRAME	100															
						tion Modif	iers		Adj.										ING NOTES
									-	_	1	G	ross Livin	g/Building Area	1,8	)2		IMPS ON ADJACENT PA	
													Perimeter 194					(PPID ACCOUNT NOT B 9/11/15	ILLED 2012). RJS
														Perimeter	1	74		19/11/15	
# Bld		Date	User ID							Ac	Activity Notes								
1 0-0	0 11,	/08/2018	8 aclancy	REXT BY A	VH - 0	9/25/201	8												
									EXTRA F	EATURES	S, ADDITIVE			MENTS					
# Cad			Description		0	Bld itv #	Lamath	Width	Units Ur	is Dulas	Year	Roll	%	RCN	% Good	DRC	Override Value		Votes
# Cod			Description		Qual		Length	wiatn		it Price	Built	Year	Comp	-		DRC		P	lotes
1 FPS			NGLE 1 STORY			BLD 1-1	0	0	1	3,764.8				3,76			0		
2 WPR 3 YIM		, PRESSUR IMPROVEM	RE SYSEM & SEPTIC	2		30 1-1 30 1-1	0	0	1	1,088.0 1,593.7			0	1			0		
2 1 IM	IP YARD	IMPROVEM	MENTS			30 1-1	U	U	1	1,593.	1990		"	1,5	0.0		U		
LAND VAI	LUE DO	OR Code	100 Neighl	borhood 59	930.25 II	BYY - Go					Land Siz				Unit Type	AC			
		_					Unit	Sub	Unit	Influ	ence 1	Influ	ience 2	Taxa	ble			Land Natas	

Code

Value

113,149

Create Code/Year:

Owner 1: UNITED STATES OF AMERICA

Owner 2: Owner 3:

#### WASHOE COUNTY APPRAISAL RECORD 2019

APN: 050-210-37

Card 1 of 2

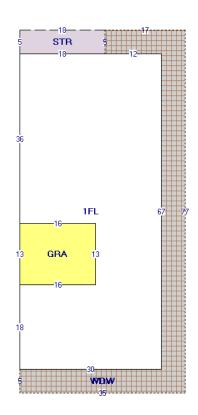
Attachment E Page 44

Tax District: 4000

printed: 12/03/2018

**ACTIVE** 

IBYY - Government Owned



	BUILDING PERMITS													
	Date	Permit #	Description	Amount	Status	% Comp	Last Visit/Appr/Results	Notes						
_			1											

UNITED STATES OF 2780301 12/23/2002 PAS1 3MNT CONSERVATION FUND 2753502 10/24/2002 PAS1 3NTT													
Grantor	Document	Date	LUC	Verif	Terms	Sales	Notes						
UNITED STATES OF	2780301	12/23/2002	PAS1	3MNT									
CONSERVATION FUND	2753502	10/24/2002	PAS1	3NTT									
FALCON CAPITAL LLC,	2540799	04/05/2001	120	2MQC	1CTS	7,500,000	A SEE 050-210-06						
	2405081	12/10/1999	120	1GCR	1CTS	558,379	A VERIFIED AT T.C.						

#	Bld	Date	User ID	Activity Notes
2	0-0	09/26/2017	smans	REXT BY AH - 08/31/2017
3	0-0	10/03/2016	rlope	REXT BY DRS - 09/07/2016
4	0-0	03/10/2016	mluns	DELETE APRO SKETCH
5	0-0	03/10/2016	mluns	DELETE APRO SKETCH
6	0-0	11/16/2015	sjack	REXT BY X - OCTOBER, 2015
7	0-0	11/05/2015	sjack	REXT BY DRS - OCTOBER, 2015
8	1-1	09/26/2014	PRCL	IMPS ON ADJACENT PARCEL TO THE WEST (PPID ACCOUNT NOT BILLED 2012).
10	0-0	11/14/2013	prcl	IMPS ON ADJACENT PARCEL TO THE WEST (PPID ACCOUNT NOT BILLED 2012).
11	1-1	09/18/2013	drsta	REXT IBYY IMPROVEMENT LINE DONE 09/18/2013 BY REVIEWED-NO CHGS ON IMP
Ц_				

Situs & Keyline Description: 1135 US HIGHWAY 395 S WASHOE COUNTY FR SEC 26 TWP 17 RGE 19

This information is for use by the Washoe County Assessor for assessment purposes only.

Owner & Mailing Address: UNITED STATES OF AMERICA NONE RENO, NV 00000

#### WASHOE COUNTY APPRAISAL RECORD APN: 050-210-37 2019

printed: 12/03/2018

ACTIVE

IBYY - Government Owned

WMPA18-0009 & WRZA18-0008

Card 2 of 2

Attachment E Page 45

VALUATION HISTORY												DΛ	DCEL VA	ALUE SUMMARY		Data	haco D	oll Year	Prior % Complete	% Complete	
_	Roll	Tavabla		Land						Tatal	Tatal	Drimo	ry Valuatio			MAKY ing Level Co			oli real	Prior % Complete	% Complete
	ear	Taxable Land		Land New		axable rovements		rovemen New		Total axable	Total Assessed		ng Value	vii	Bullu	ing hever co	PRO	D			
	9 VN	113,1	1 / 0		0	OVCINCIA	_	11011	0	113,149	39,6			l			_				
	8 FV	113,1			ก				0	113,149	39,6		Feature Va	lue			1.40				
	7 FV	113,1			ō		ő		ō	113,149	39,6	na Lana				113,		$\vdash$			
	6 FV	113,1			0		0		0	113,149	39,6	<sub>02</sub>   Taxab	le Value			113,				Reopen	Code:
	5 FV	113,1			o		0		0	113,149	39,6		ption			113,	149			·	
	4 FV	113,1			0		0		0	113,149	39,6			F	LAGS					Reappraisal	
	3 FV	113,1			0		0		0	113,149	39,6		Type			Value				•	_
	2 FV	113,1			0		0		0	113,149	39,6		Code		NFM						Name Objects
	1 FV 0 FV	113,1 113,1			0		0		0	113,149 113,100	39,6 39,5		ible for	Form?	NO				NC / C	New Land	New Sketch
	9 FV	96,1			ก				0	96,135	33,5	47 Low (	Cap Perce	ntage	0						
	8 FV	2,828,			0		0		0	2,828,700	990,0				PPID			В	By:	Date:	
																			-7.		
				DETAILS				DING FE	ATURES	AND ADJUS						BUILDING SUB					OST SUMMARY
		Code	е	Description			egory				Units	Code			scription		Yr Blt	Units	Cost New	Tot Lump Sum Adj	24,689
Тур		RES		Residential		Plu	mbing F	'ixture:	s			ll 1FL	1FLR -	FIRST F	LOOR			1,764	135,828	Sub Area-RCN	220,196
	upancy	001		Sgl Fam Res	3 ~	Bas	e Appli	ance F	rom MS			1 2FL	2FLR -	SECOND	FLOOR			390	30,030	% Incomplete	100
	ry/Frame			TWO STORY		Liv	ing Uni	ts in I	Building	f		1 DRO	DO -	No Valu	e Drawn	for Info		60	0	% Depreciation	43.50
Qua	lity	25		Fair-Averag	ge	Bed	rooms					2 PRM	PRF2 -	PORCH F	ROOF META	AL		1,047	10,784	\$ Dep & Inc	220,196
					ear of		h - Ful	1				2 STR	STRM -	STORAGE	ROOM			105	3,994	Obso/Other Adj.	0
	ar Built	WAY	L'	%Comp Addr	n/Remo	odel Bat	h - Hal	f				1 WDW			CK WOOD			1,419	14.871	Sub Area DRC	0
1	1990	1990		0														, .	, -	Additive DRC	0
		<b>BUILDING C</b>	HAI	RACTERISTICS																Total DRC	
Cate	gory	Code		Туре	•	%														Override	
Ext	. Wall	2	P	PLYWOOD/FR ~		100														Cost Code	89502
Roof	f Cover	8	M	METAL ~ METAL		100															IARACTERISTICS
Base	е	1	M	MS FLOOR ADJ		100															United States of
Heat	ting Ty	pe 1		FA ~ FORCED		100	_					_								Special Prop Code Water	None
	Floor	2		NOOD		100 Bas	e Rate A		nt		Adj.									Sewer	None
Ener		3		MODERATE ~		100 CCM	SFR Fr	ame			1.050									Street	Paved
	ndation	1"	- 1	MODERATE ~		100 Loc	al Reno	Frame			1.050	00									
	macion smic	1		SEISMIC FRAME		100															
рета	SIIIIC	1	S	DETOMIC PRAME			struction	Modific	ers		Adj.									BUILDII	NG NOTES
						5011	ioti uotioi	· Mounte	,,,,		Auj.					/Duilding A	0.1			IMPS ON ADJACENT PAR	
												L		G	russ Living	/Building Area	2,1			(PPID ACCOUNT NOT BI	
<u></u>			$\perp$									Perimeter 254								9/11/15	
#	Bld	Date		User ID								Activity Notes								APN 050-210-37 1135	S US 395 N CC HWY
9	2-1	09/26/20	14	PRCL	IMPS (	ON ADJAC	CENT PAR	RCEL TO	THE WES	ST (PPID AC	COUNT NOT	OUNT NOT BILLED 2012).									
		•									EXTRA I	EATURES	S, ADDITIV	ES, AND	ADJUSTN	IENTS				•	
								Bld					Year	Roll	%		%		Override		
#	Code			Description			Quality	# L	_ength \	Width U	nits U	nit Price	Built	Year	Comp	RCN	Good	DRC	Value	N	otes
4	FPS2	FIREPLACE S	ING	LE 2 STORY			EBLD		0	0	1	4,680.	55 1990		0	4,68	1 0.0		0		
5	FWCO	FLATWORK CO	NCR.	ETE			30		0	0	300	6.3			0	1,84			0		
6	SHD3	SHED WOOD					30		0	0	192	22.8			0	4,39			0		
7	STR2			ake note in sket	ch)		30		0	0	1	1,510.0			0	1,51			0		
8	YIMP	YARD IMPROV	EME	NTS			30	2-1	U	U	1	1,593.	78 1990		0	1,59	4 0.0		U		
																	1				
																	1				
														1			1				
																	1				
																	1				
																	1				
																	1				
																	1				
LAND VALUE DOR Code 100 Neighborhood 5930.25 IBYY - Government Owned								Owned			Land S	ize	113	.1490	Unit Type	AC					
									Unit	Sub	Unit		ence 1		ience 2	Taxa					
#	Code		Des	scription		Zone	U	nits	Туре	Туре	Price	Code	%	Code	%	Valu	ue			Land Notes	
.																					
							1					1		1							

Tax District: 4000

Create Code/Year:

Owner 1: UNITED STATES OF AMERICA

Owner 2: Owner 3:

## WASHOE COUNTY APPRAISAL RECORD 2019

APN: 050-210-37

Card 2 of 2 **Attathment E Page 46** 

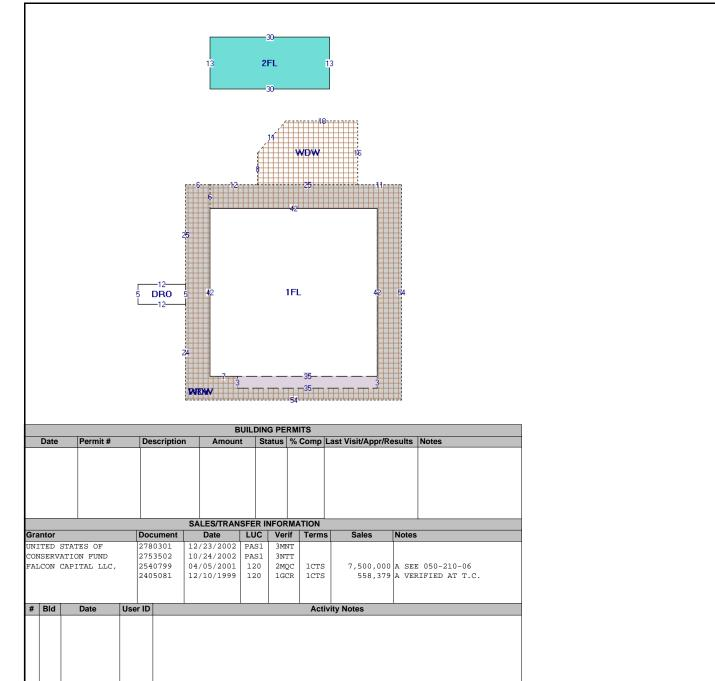
Tax District: 4000

printed: 12/03/2018

ACTIVE

930.25

IBYY - Government Owned





#### South Truckee Meadows/Washoe Valley Citizen Advisory Board

**DRAFT:** Approval of these draft minutes, or any changes to the draft minutes, will be reflected in writing in the next meeting minutes and/or in the minutes of any future meeting where changes to these minutes are approved by the CAB. Minutes of the regular meeting of the South Truckee Meadows/Washoe Valley Citizen Advisory Board held January 3, 2019 6:00 p.m. the South Valleys Library at 15650A Wedge Parkway, Reno, Nevada.

**1. \*CALL TO ORDER/ DETERMINATION OF QUORUM -** Meeting was called to order at by Patricia Phillips at 6:00 p.m.

**Member Present:** Patricia Phillips, Kimberly Rossiter, Tom Burkhart, Shaun O'Harra. A quorum was determined.

**Absent:** Jim Rummings (excused), Bob Vaught (alternate, not excused).

- 2. \*PLEDGE OF ALLEGIANCE Patricia Phillips led the Pledge of Allegiance.
- **3. \*PUBLIC COMMENT -** No public comments were made.
- **7. DEVELOPMENT PROJECTS** The project description is provided below.

## 7.A. Master Plan Amendment Case Number WMPA18-0009 and Regulatory Zone Amendment WRZA18-0008-

Request for community feedback, discussion and possible action to forward community and Citizen Advisory Board comments to Washoe County staff on a request:

- (1) To adopt an amendment to the South Valleys Area Plan, a component of the Washoe County Master Plan, to add the Master Plan Category of Rural (R) on a ±2.56 acre parcel that was previously part of the Nevada State Department of Transportation (NDOT) right-of-way and currently has no assigned Master Plan Category; and
- (2) Subject to final approval of the associated Master Plan Amendment, to recommend adoption of an amendment to the South Valleys Regulatory Zone Map, to add the Regulatory Zone of General Rural (GR) on a ±2.56 acre parcel that was previously part of the Nevada State Department of Transportation (NDOT) right-of-way and currently has no assigned Regulatory Zone. (for Possible Action)
- Applicant/Property Owner: Washoe County/Michael L D & Penny Sayan
- Location: Between I-580 & US395 and adjacent to the west of 1020 US Highway 395 S
- Assessor's Parcel Number: 046-051-49
- Staff: Julee Olander, Planner, 775-328-3627; jolander@washoecounty.us
- Reviewing Body: Tentatively scheduled for the Planning Commission on February 5, 2019

Julee Olander, Planner, provided a project overview:

- The goal of this case is to bring this property back under Washoe County jurisdiction instead of NDOT right-a-way.
- Master Plan would be amended to Rural (R) and add the regulatory zone General Rural (GR).
- There are two houses on the property which are in disrepair.
- There is a well and septic on the property which restricts any commercial type uses. The owner has indicated that he is ok with GR zoning designation.

- The designation requires 40 acres and this lot would not be conforming as it doesn't meet the minimum size.
- If the property owner wants to re-zone the property commercial he would need to come back before this board.
- It's a right-in, right-out access.
- They can live on the property that the property owner is refurbishing.

Tom Burkhart asked the impetuous of the change. Julee Olander said NDOT doesn't need the property anymore. Mr. Sayan was able to purchase the property back.

Dennis Sayan, property owner, said he built property 25 years ago, NDOT thought they needed it when they built the freeway, and took the property. It is surplus land. He has been working on acquiring the property back. Mr. Sayan said he has 1,000 feet of road frontage. He said he would like to use it for a nursery, kennel, or have someone come in and enjoy wine by the pond. He spoke about water and sewer. There are a lot of properties on septic and well. It would need to get a special use permit for some commercial uses. He said he wants to keep this property open for the public. He said if the property needs to be brought up to standard, he will do that. He said it was a home, duplex.

Patricia Phillips asked if there were any other options for other zoning. Ms. Olander said he is constrained due to septic on the property and being in the TMSA. She said there is a conversation happening about little Washoe City area. Currently, there are no other avenues for other zoning. There is opportunity for future discussion about other zoning. The health department doesn't allow commercial on properties with septic. The current septic wasn't built for commercial use.

Bill Naylor said the county has made a point not to make fragmented zoning. He spoke about zoning designations. High density rural for 2.5 acre parcel would be acceptable. It would be rural and consistent with this property. Marijuana property is on a closed system per regulation.

Mr. Sayan said he appreciate exploring alternative zoning. He said it's a unique property as it sits on US Highway 395 with 1000 feet of frontage road. Mr. Sayan said we need to bring people into that area and not sit dark at night. There are other properties with septic that are commercial and this one should be grandfathered in.

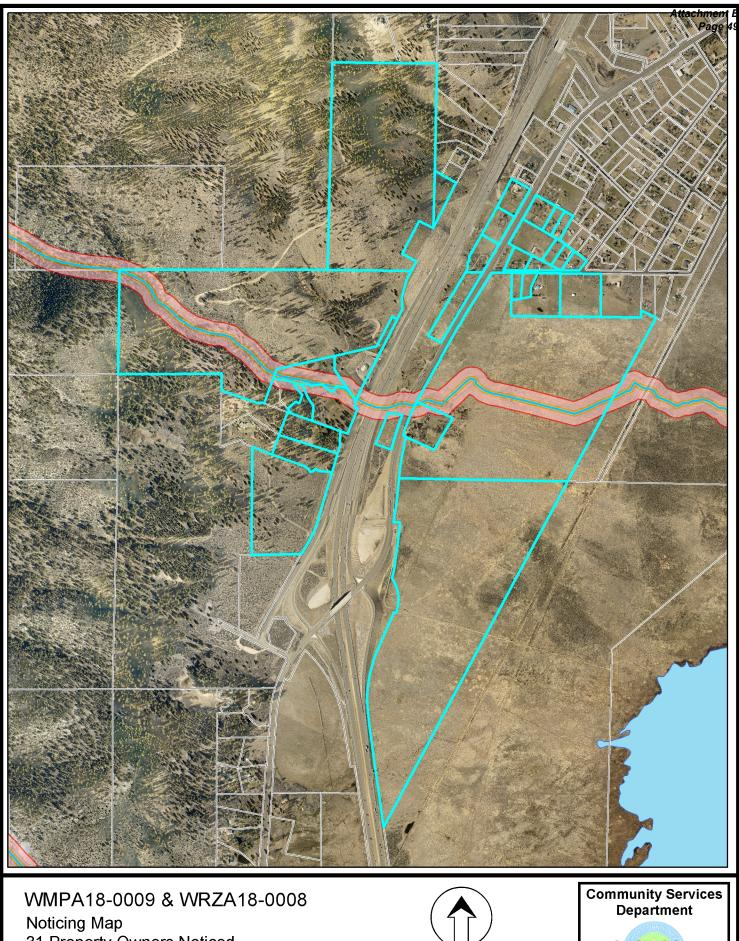
MOTION: Tom Burkhart moved to recommend approval Master Plan Amendment Case Number WMPA18-0009 and Regulatory Zone Amendment WRZA18-0008. Kimberly Rossiter seconded the recommendation for approval. Motion passed unanimously.

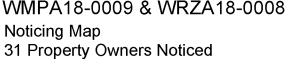
**8. \*PUBLIC COMMENT –** There were no requests for public comment.

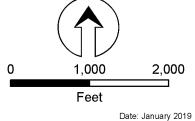
**ADJOURNMENT** – the meeting adjourned at 7:26 p.m.

Number of CAB members present: 4 Number of Public Present: 20 Presence of Elected Officials: 0

Number of staff present: 2









From: Rubio, Wesley S
To: Olander, Julee

Subject: RE: Request for comments for MPA & RZA for newly created parcel

Date: Thursday, November 29, 2018 8:32:07 AM

Attachments: image006.png

image007.png image008.png image009.png image010.png image011.png

#### Hi Julee,

WCHD doesn't have any objections to this moving forward as proposed below. The site has an existing septic and well that have been permitted through WCHD. The only item to ensure is that the well serving the house is on the same parcel as the SFD, or they will need to get additional review and approval from DWR (Division of Water Resources) with the State.

#### wes

From: Olander, Julee

Sent: Tuesday, November 20, 2018 1:51 PM


To: Vesely, Leo; Klein, Kris; Smaltz, Tara M; English, James; Rubio, Wesley S; Beaver, Lisa; Coon, Don; Rebecca Kapuler

Cc: Lloyd, Trevor

Subject: Request for comments for MPA & RZA for newly created parcel

The Washoe County Planning and Building Division has received a request to establish master plan designation and regulatory zoning for a newly created 2.56 acre parcel (APN: 046-051-49) that was previously part of NDOT right-of-way (see map below). A master plan and regulatory zone amendment are being initiated to resolve and create the master plan designation and zoning for this parcel. There is an existing house on the property with a well and septic. The proposal is to designate the parcel Rural (R) and with a zoning of General Rural (GR). This zoning will create a non-conforming parcel however, this designation and zoning will match with the designation and zoning of the parcel to the north. The County is bringing this request forward to the Planning Commission and then if approved the Board of County Commissioners and the Regional Planning Commission. This being a MPA an RZA you can only comment, the request cannot be conditioned. Please let me know if you have any comments for this request or if you need more information and please provide your comments by December 4<sup>th</sup>.





Thank you,



#### Julee Olander

Planner | Community Services Department- Planning & Building Division | jolander@washoecounty.us | Office: 775.328.3627 | Fax: 775.328.6133 1001 E. Ninth St., Bldg A., Reno, NV 89512

? ? ? ?

Connect with us: <u>cMail</u> | <u>Twitter</u> | <u>Facebook</u> | <u>www.washoecounty.us</u>



# WASHOE COUNTY PLANNING COMMISSION Meeting Minutes

**Planning Commission Members** 

Sarah Chvilicek, Chair Larry Chesney, Vice Chair James Barnes Thomas B. Bruce Francine Donshick Philip Horan Michael W. Lawson Trevor Lloyd, Secretary Tuesday, February 5, 2019 6:30 p.m.

Washoe County Commission Chambers 1001 East Ninth Street Reno, NV

The Washoe County Planning Commission met in a scheduled session on **Tuesday, February 5**, **2019**, in the Washoe County Commission Chambers, 1001 East Ninth Street, Reno, Nevada.

#### 1. \*Determination of Quorum

Chair Chvilicek called the meeting to order at 6:30 p.m. The following Commissioners and staff were present:

Commissioners present: Sarah Chvilicek, Chair

Larry Chesney, Vice Chair

James Barnes Thomas B. Bruce Francine Donshick

Michael W. Lawson (By phone)

Philip Horan (By phone)

Staff present: Trevor Lloyd, Secretary, Planning and Building

Kelly Mullin, Senior Planner, Planning and Building

Chad Giesinger, Planning Manager, Planning and Building

Julee Olander, Planner, Planning and Building Chris Bronczyk, Planner, Planning and Building

Roger Pelham, MPA, Senior Planner, Planning and Building Vahid Behmaram, Water Management Planner Coordinator Dwayne Smith, Director, Engineering and Capital Projects

Nathan Edwards, Deputy District Attorney, District Attorney's Office

Katy Stark, Recording Secretary, Planning and Building

Donna Fagan, Office Support Specialist, Planning and Building

#### 2. \*Pledge of Allegiance

Commissioner Donshick led the pledge to the flag.

#### 3. \*Ethics Law Announcement

Nathan Edwards, Deputy District Attorney, provided the ethics procedure for disclosures.

#### 4. \*Appeal Procedure

Secretary Trevor Lloyd recited the appeal procedure for items heard before the Planning Commission.

#### 5. \*Public Comment

Pam Roberts said the Citizen Advisory Boards need expansive powers other than plan changes. She said she lives in the SPA in Palomino Valley. She said there were parcel map reviews that did not go through the CAB. She thinks the CAB needs expanded powers other than development plans. It would serve the valley and other parts of the County better.

Susan Ambrose, representing Warm Springs Rural CAB, asked the Commissioners to listen to what the CAB members have to say. Please share the information with the County Commissioners. She requested a public workshop with all the CABs to discuss restoring the CABs' power. She spoke about an incident where a speaker was not able to get on the agenda. There are many things in our community other than development projects such as fire updates. Sometimes the little things such as tumble weed removal are an important topic to hear. There is no longer a public forum for citizens to be heard.

Greg Dennis said Medium Density Rural is five acres per parcel. General Rural zoning is 40 acres per parcel. If we get into the distinction of zoning changes, we should think about parcels being eight times smaller than the 40 acre parcels we live on. Look to address this in the future. He spoke about Washoe County CAB Article 993, Ordinance 818, which talked about how the CABs were created and what a CAB could do or could not do.

For the record, Commissioners Horan and Lawson confirmed they had joined the meeting via phone. They confirmed they knew they were being recorded.

#### 9. Public Hearings

- C. Master Plan Amendment Case Number WMPA18-0009 and Regulatory Zone Amendment Case Number WRZA18-0008 (1015 US Highway 395 S) For possible action, hearing, and discussion to initiate and adopt an amendment to:
- (1) To adopt an amendment to the South Valleys Area Plan, a component of the Washoe County Master Plan, to add the Master Plan Category of Rural (R) on a ±2.56 acre parcel that was previously part of the Nevada State Department of Transportation (NDOT) right-of-way and currently has no assigned Master Plan Category, and, if approved, authorize the chair to sign a resolution to this effect; and
- (2) Subject to final approval of the associated Master Plan Amendment change and a finding of conformance with the 2012 Truckee Meadows Regional Plan, to recommend adoption of an amendment to the South Valleys Regulatory Zone Map, to add the Regulatory Zone of General Rural (GR) on a ±2.56 acre parcel that was previously part of the Nevada State Department of Transpiration (NDOT) right-of-way and currently has no assigned Regulatory Zone, and, if approved, authorize the chair to sign a resolution to this effect.

Applicant: Washoe County

Property Owners: Michael D & Penny L Sayan
 Location: 1015 US Highway 395 S

Assessor's Parcel Number: 046-051-49
 Parcel Size: ±2.56 acres

Master Plan Category: Not Assigned
 Regulatory Zone: Not Assigned
 Area Plan: South Valleys

Citizen Advisory Board: South Truckee Meadows/Washoe Valley

• Development Code: Authorized in Article 820, Amendment of Master Plan;

and Article 821, Amendment of Regulatory Zone

Commission District: 2 – Commissioner Lucey
 Prepared by: Julee Olander, Planner

Washoe County Community Services Department

Planning and Building Division

• Phone: 775.328.3627

• E-Mail: jolander@washoecounty.us

Chair Chvilicek opened the public hearing.

Trevor Lloyd read the agenda item.

Chair Chvilicek called for disclosures. There were no disclosures.

Julee Olander, Planner, provided a staff presentation.

Public Comment:

Dennis Sayan said he is asking for flexibility on the zoning. It is not your normal property. There is 800 feet of frontage. He would like to do a nursery.

With no further public comments, Chair Chvilicek closed the public comment period.

MOTION: Commissioner Chesney moved that, after giving reasoned consideration to the information contained in the staff report and information received during the public hearing, the Washoe County Planning Commission adopt the resolution contained at Exhibit A of the staff report to amend the Master Plan as set forth in Master Plan Amendment Case Number WMPA18-0009 having made the following five findings in accordance with Washoe County Code Section 110.820.15(d) and the findings required by South Valleys Area Plan Policy SV.29.1 and SV.29.3. He further moved to certify the resolution and the proposed Master Plan Amendments in WMPA18-0009 as set forth in the staff report for submission to the Washoe County Board of County Commissioners and authorize the chair to sign the resolution on behalf of the Planning Commission.

He moved that after giving reasoned consideration to the information contained in the staff report and information received during the public hearing, the Planning Commission recommend adoption of Regulatory Zone Amendment Case number WRZA18-0008 to the Washoe County Board of Commissioners, having made all the appropriate findings in accordance with Washoe County Code Section 110.821.15(d). He further moved to certify the resolution and the proposed Regulatory Zone Amendment in WRZA18-0008 as set forth in this staff report for submission to the Washoe County Board of Commissioners and authorize the chair to sign the resolution included as Exhibit B for this matter on behalf of the Planning Commission.

Commissioner Donshick seconded the motion to approve Master Plan Amendment Case Number WMPA18-0009 and Regulatory Zone Amendment Case Number WRZA18-0008. The motion passed unanimously, with a vote of seven for, none against.

#### 12. \*General Public Comment and Discussion Thereof

With no request for public comment, the chair closed the public comment item.

13. Adjournment - The meeting adjourned at 9:34 p.m.

Respectfully submitted,

Katy Stark, Recording Secretary

Approved by Commission in session on March 5, 2019.

Trevor Lloyd, Secretary to the Planning Commission